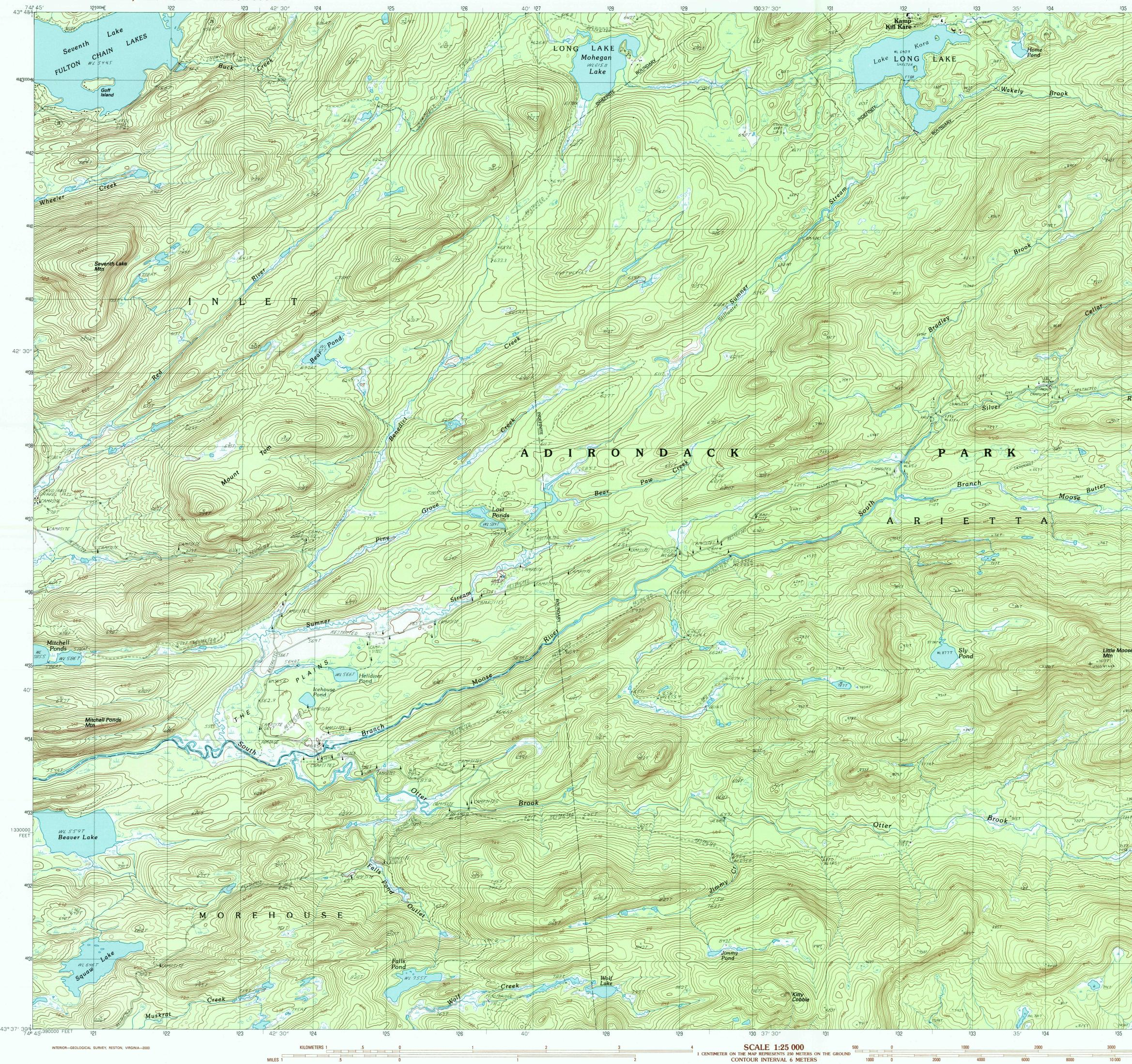
### WAKELY MOUNTAIN, NEW YORK HAMILTON COUNTY



1000 0

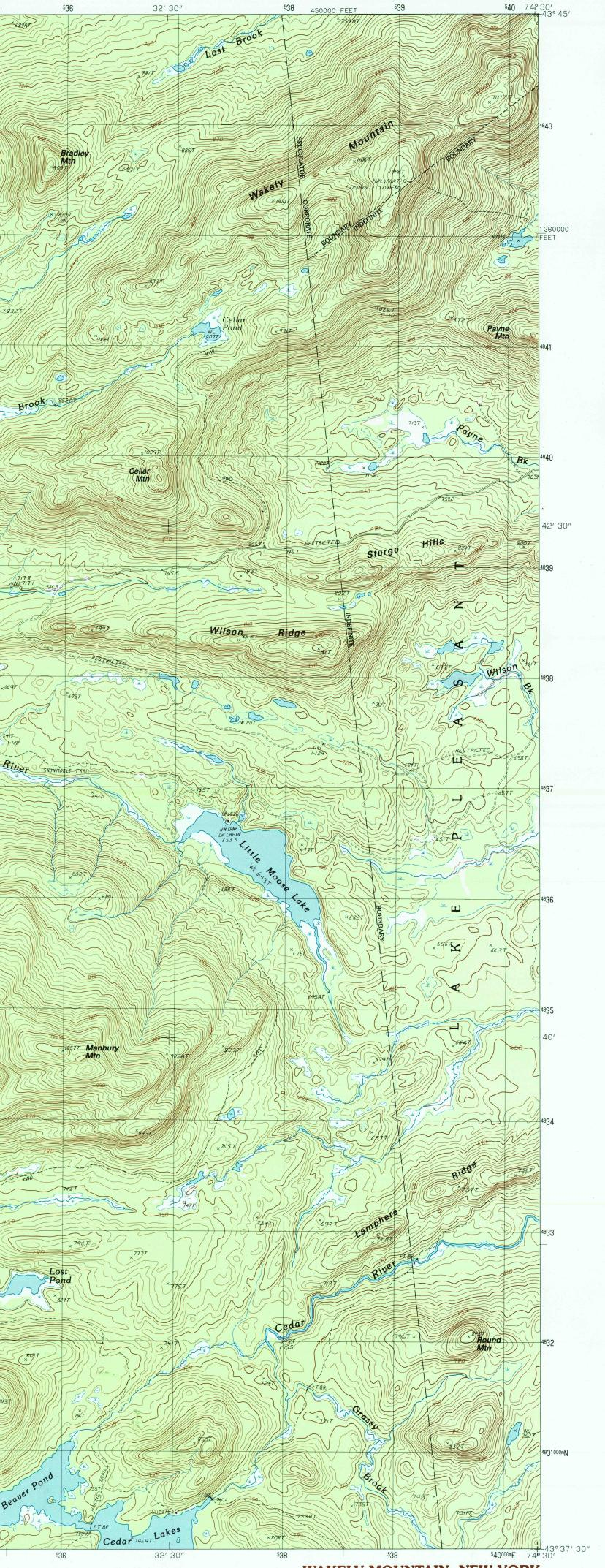
5000 METERS

16 000 FEET

14 000

#### 7.5 X 15 MINUTE SERIES (TOPOGRAPHIC) 450000 FEET 539 538

32' 30"

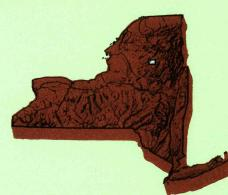


WAKELY MOUNTAIN, NEW YORK PROVISIONAL EDITION 1997

### **USGS** science for a changing world

# Wakely Mountain NEW YORK

1:25 000-scale metric topographic map



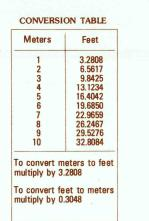
### 7.5 X 15 MINUTE QUADRANGLE SHOWING

- Contours and elevations
- in meters Highways, roads and other manmade structures
- Water features • Woodland areas
- Geographic names

U.S. Department of the Interior U.S. Geological Survey **PROVISIONAL EDITION 1997** 

PRODUCED BY THE UNITED STATES GEOLOGICAL SURVEY<br/>DERIVED FROM IMAGERY DATED.1983<br/>1983<br/>PHOTOINSPECTED USING IMAGERY TAKEN.1997<br/>NO<br/>MAJOR CULTURE OR DRAINAGE CHANGES OBSERVED<br/>SURVEY CONTROL CURRENT AS OF.1986<br/>BOUNDARIES VERIFIED.1999<br/>PROJECTION.UNIVERSAL TRANSVERSE MERCATOR<br/>1000-METER UNIVERSAL TRANSVERSE MERCATOR GRID.ZONE 18<br/>10,000-FOOT STATE GRID TICKS.NEW YORK, EAST ZONE<br/>UTM GRID DECLINATION.14°30' WEST<br/>VERTICAL DATUMNORTH AMERICAN DATUM OF 1929<br/>HORIZONTAL DATUM.NORTH AMERICAN DATUM OF 1927<br/>(NAD 83) is shown by dashed<br/>comer ticks. The values of the shift between NAD 27 and NAD 83<br/>for 7.5-minute intersections are obtainable from National<br/>Geodetic Survey NADCON software<br/>There may be private inholdings within the boundaries of<br/>Federal and State reservations shown on this map

**CONTOUR INTERVAL 6 METERS** CONTROL AND FIELD ESTABLISHED ELEVATIONS SHOWN TO THE NEAREST 0.1 METER OTHER ELEVATIONS SHOWN TO THE NEAREST METER



	1	2		
	4	N-Los		
	6	7		
NORTH	2 Raqu 3 Blue 4 Old F 5 India 6 Honn 7 West	1 Eagle Bay 2 Raquette Lake 3 Blue Mtn Lake 4 Old Forge 5 Indian Lake 6 Honnedaga Lak 7 West Canada Li 8 Page Mountain		

## ISBN 0-607-92777-1 9 780607 927771

ROAD LEGEND

Improved Road.. Unimproved Road . Trail ..... 🗍 Interstate Route 🌐 U. S. Route 🔵 State Route

> PROVISIONAL MAP Produced from original manuscript drawings. Infor-mation shown as of date of photography.

FOR SALE BY U.S. GEOLOGICAL SURVEY P.O. BOX 25286, DENVER, COLORADO 80225

A pamphlet describing topographic maps is available on request

RECEIVED DEC 3 1 2000 USGS NMD HISTORICAL MAP ARCHIVES

