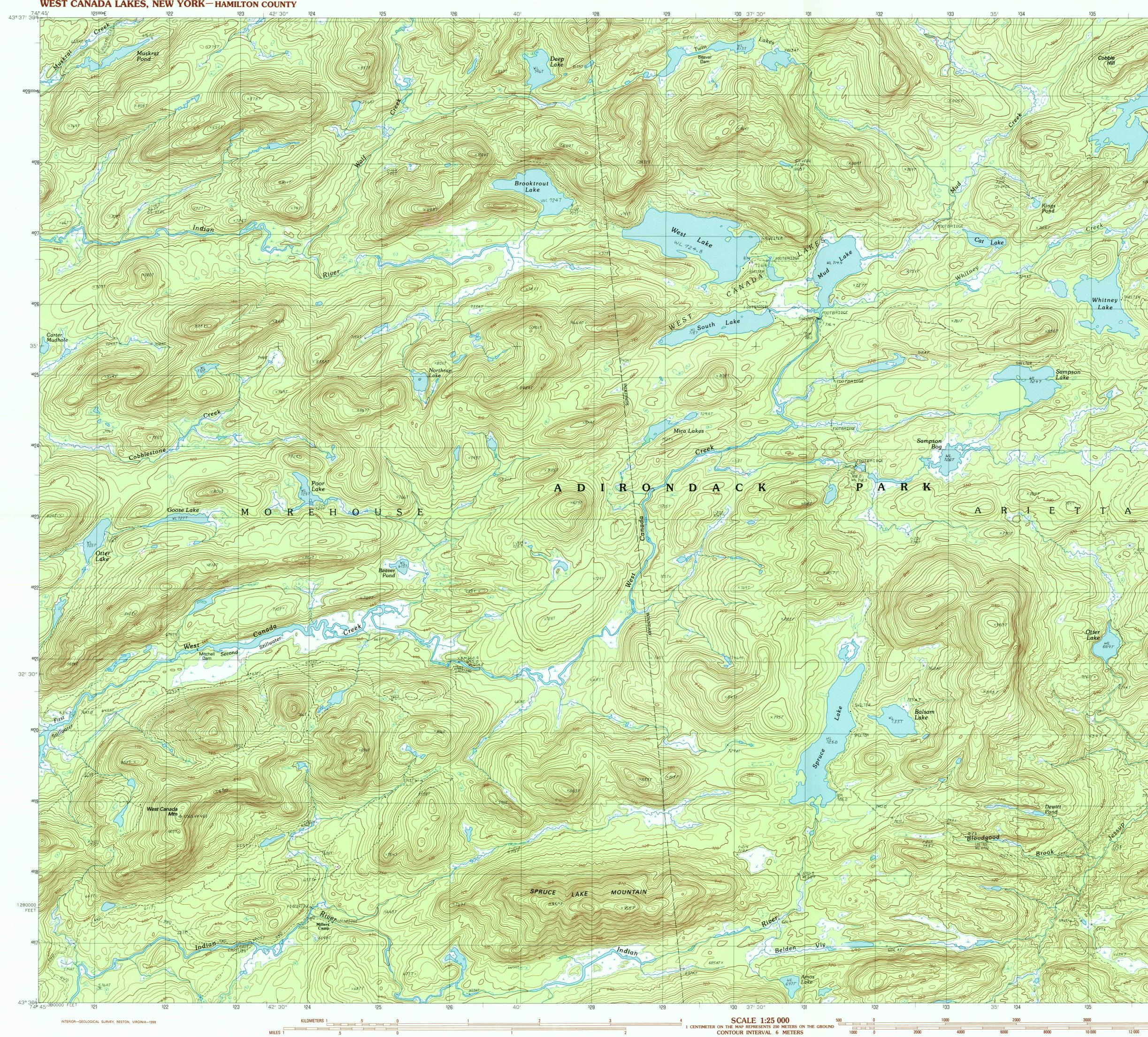
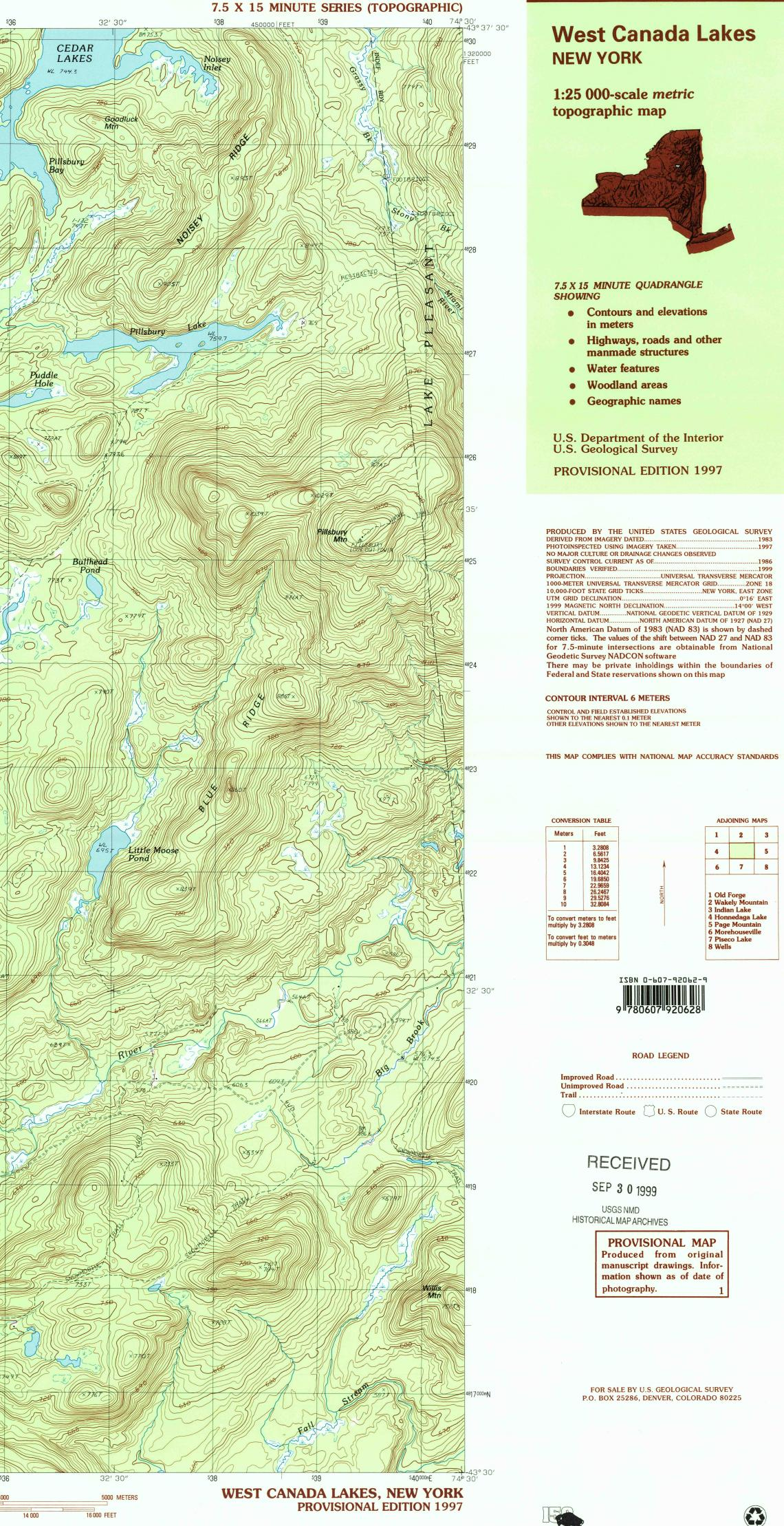
WEST CANADA LAKES, NEW YORK-HAMILTON COUNTY

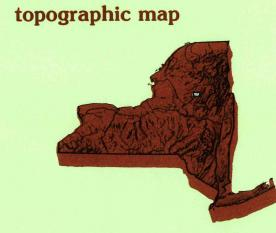




WEST CANADA LAKES, NEW YORK PROVISIONAL EDITION 1997

USGS science for a changing world

West Canada Lakes **NEW YORK** 1:25 000-scale metric



7.5 X 15 MINUTE QUADRANGLE SHOWING

- Contours and elevations
- in meters Highways, roads and other manmade structures
- Water features
- Woodland areas • Geographic names

U.S. Department of the Interior U.S. Geological Survey **PROVISIONAL EDITION 1997**

 PRODUCED BY THE UNITED STATES GEOLOGICAL SURVEY

 DERIVED FROM IMAGERY DATED
 1983

 PHOTOINSPECTED USING IMAGERY TAKEN
 1997

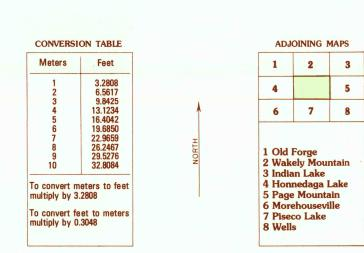
 NO MAJOR CULTURE OR DRAINAGE CHANGES OBSERVED
 1986

 SURVEY CONTROL CURRENT AS OF
 1986

 POLNDARIES VERIFIER
 1997

for 7.5-minute intersections are obtainable from National Geodetic Survey NADCON software There may be private inholdings within the boundaries of Federal and State reservations shown on this map

CONTOUR INTERVAL 6 METERS CONTROL AND FIELD ESTABLISHED ELEVATIONS SHOWN TO THE NEAREST 0.1 METER OTHER ELEVATIONS SHOWN TO THE NEAREST METER





ROAD LEGEND

Improved Road. Unimproved Road Trail

Interstate Route ÜU. S. Route OState Route

RECEIVED

SEP 3 0 1999

USGS NMD HISTORICAL MAP ARCHIVES

US Department of the Informer 1849-1999

PROVISIONAL MAP Produced from original manuscript drawings. Infor-mation shown as of date of photography.

FOR SALE BY U.S. GEOLOGICAL SURVEY P.O. BOX 25286, DENVER, COLORADO 80225

20% TOTAL RECOVERED FIBER

