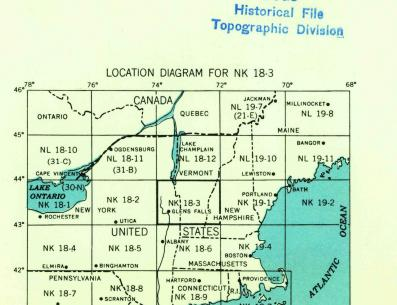
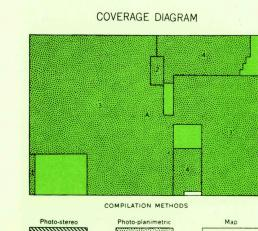



10,000-METER UNIVERSAL TRANSVERSE MERCATOR GRID TICKS, ZONE 18, SHOWN IN BLUE. 147. MAGNETIC DECLINATION FOR THIS SHEET VARIES FROM $15^{\circ}45^{\circ}$ Westerly for the center of the West edge to $14^{\circ}60^{\circ}$ Westerly for the center of the East edge. Mean annual change is negligible

R	SALE	BY	U. S.	GEOLO	GICAL	SURVEY	, WASH	INGTON	V 25, C). C.		









GLENS FALLS, UNITED STATES N4300-W7200/100x200

