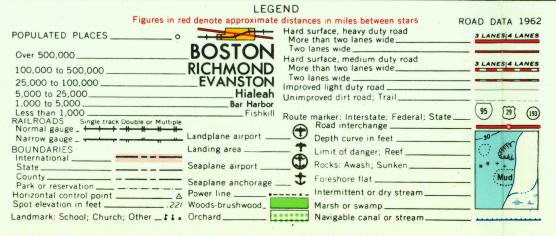
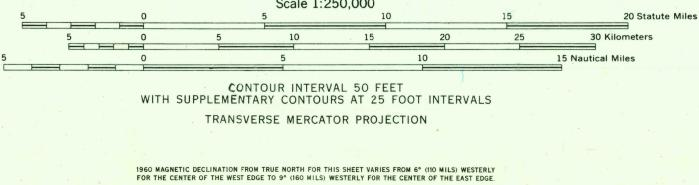


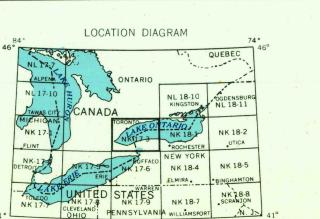
100,000-foot grids based on New York coordinate system, west zone


10,000-meter Universal Transverse Mercator grid ticks, zone 17, shown in blue





FOR SALE BY U. S. GEOLOGICAL SURVEY, WASHINGTON 25, D. C.









APR 8 1965

TORONTO, CANADA; UNITED STATES N.Y.