

40080-E1-TM-100


East Liverpool
OHIO-PENNSYLVANIAWEST VIRGINIA

1:100 000-scale metric topographic map



30 X 60 MINUTE QUADRANGLE SHOWING

- Contours and elevations in meters
- Highways, roads and other manmade structures
- Water features
- Woodland areas
- Geographic names




Produced by the United States Geological Survey Compiled from USGS 1:24 000-scale topographic maps dated 1953-1979. Planimetry revised from aerial photographs taken 1982-83 and other source data. Revised information not

field checked. Map edited 1986 Projection and 10 000-meter grid, zone 17, Universal Transverse Mercator 25 000-foot grid ticks based on Pennsylvania coordinate system, south zone, Ohio coordinate system, north zone, and West Virginia coordinate system, north zone 1927 North American Datum To place on the predicted North American Datum 1983, move the projection lines 3 meters south and 17 meters west


CONTOUR INTERVAL 20 METERS
NATIONAL GEODETIC VERTICAL DATUM OF 1929 ELEVATIONS SHOWN TO THE NEAREST METER

THIS MAP COMPLIES WITH NATIONAL MAP ACCURACY STANDARDS



FOR SALE BY U. S. GEOLOGICAL SURVEY
DENVER, COLORADO 80225, OR RESTON, VIRGINIA 22092

Topographic Map Symbols



A pamphlet describing topographic maps is available on request