


1:100 000-scale metric topographic map of Cottage Grove **OREGON**



30 X 60 MINUTE QUADRANGLE

- Contours and elevations
- in meters Highways, roads and other
- manmade structures
- Water features
- Woodland areas
- Geographic names



1979


Produced by the United States Geological Survey Compiled from USGS 1:62 500-scale topographic maps dated 1942–1957. Planimetry revised from aerial photographs taken 1974–75, and other source data. Revised information not field checked. Map edited 1979 Projection and 10 000-meter grid, zone 10, Universal Transverse Mercator
25 000-foot grid ticks based on Oregon coordinate
system, south zone. 1927 North American Datum
To place on the predicted North American Datum 1983
move the projection lines 22 meters north and 96 meters east

CONTOUR INTERVAL 50 METERS WITH SUPPLEMENTARY CONTOURS AT 10-METER INTERVALS NATIONAL GEODETIC VERTICAL DATUM OF 1929

There may be private inholdings within the boundaries of the National or State reservations shown on this map


THIS MAP COMPLIES WITH NATIONAL MAP ACCURACY STANDARDS

FOR SALE BY U.S. GEOLOGICAL SURVEY DENVER, COLORADO 80225, OR RESTON, VIRGINIA 22092





Topographic Map Symbols



JUN 3 1996