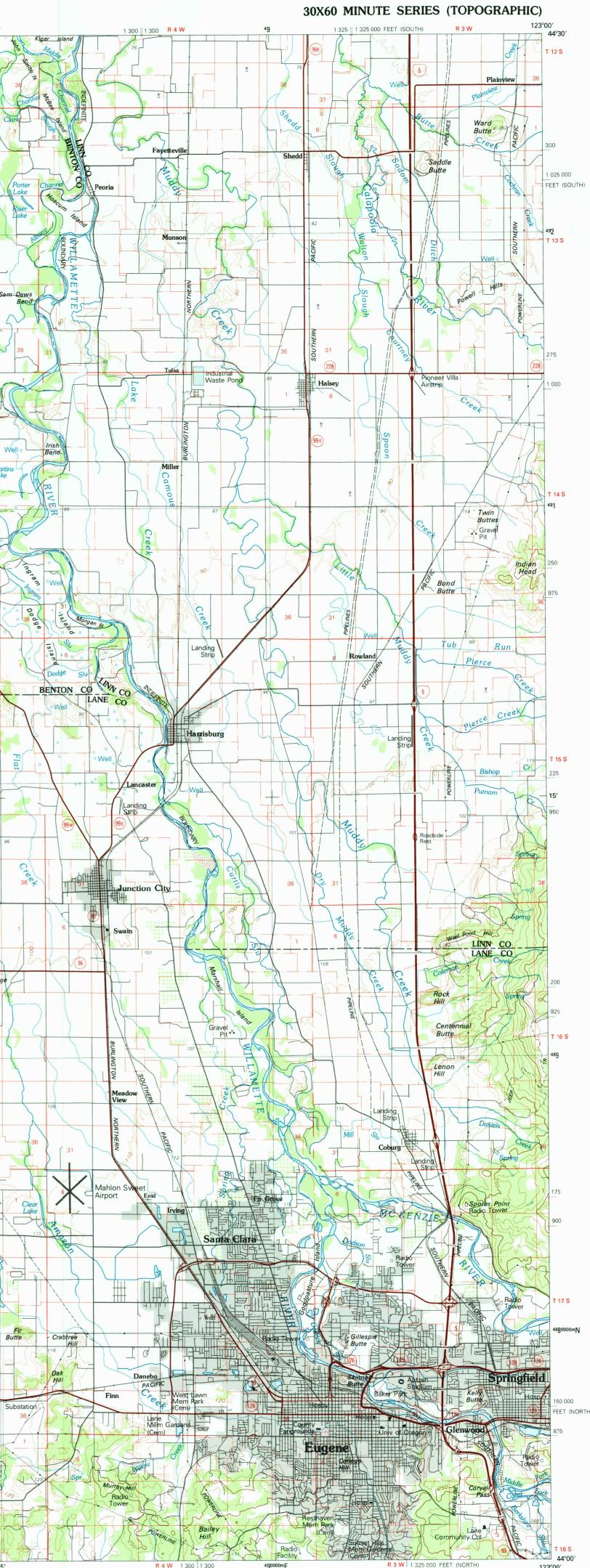


MILES 0

0



20 000 METERS

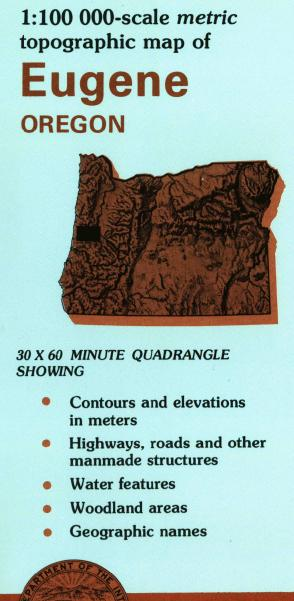
65 000 FEET

60 000

45 000

50 000

55 000




Produced by the United States Geological Survey Compiled from USGS 1:24 000 and 1:62 500-scale topographic maps dated 1956–1975. Planimetry revised from aerial photographs taken 1975 and other source data. Revised information not field checked. Map edited 1980

Projection and 10 000-meter grid, zone 10, Universal Transverse Mercator 25 000-foot grid ticks based on Oregon coordinate system,

south and north zones 1927 North American Datum

To place on the predicted North American Datum 1983 move the projection lines 23 meters north and 96 meters east There may be private inholdings within the boundaries of the National or State reservations shown on this map

CONTOUR INTERVAL 50 METERS WITH SUPPLEMENTARY CONTOURS AT 10-METER INTERVALS NATIONAL GEODETIC VERTICAL DATUM OF 1929

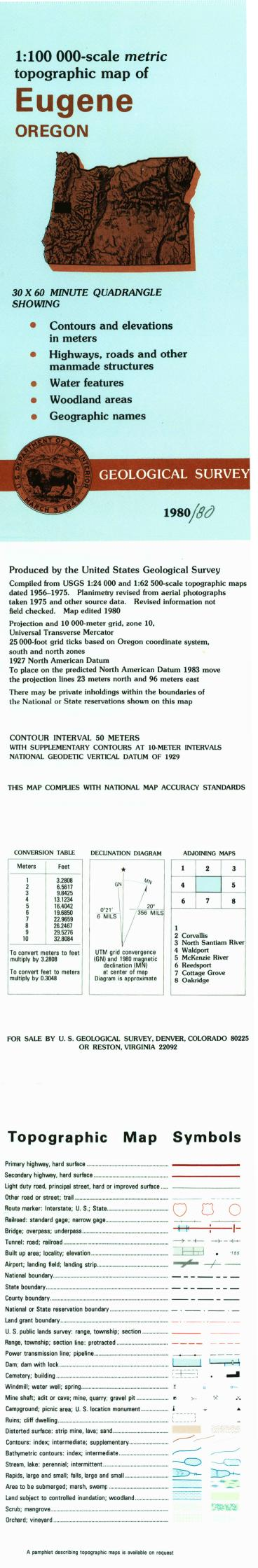


FOR SALE BY U.S. GEOLOGICAL SURVEY, DENVER, COLORADO 80225 OR RESTON, VIRGINIA 22092

Topographic N	lap S	yı
---------------	-------	----

nary highway, hard surface	
ondary highway, hard surface	
t duty road, principal street, hard or improved surface	
er road or street; trail	
te marker: Interstate; U. S.; State	\bigcirc
road: standard gage; narrow gage	
lge; overpass; underpass	+
nel: road; railroad	
t up area; locality; elevation	
ort; landing field; landing strip	
ional boundary	
te boundary	
nty boundary	
ional or State reservation boundary	
d grant boundary	
S. public lands survey: range, township; section	
ge, township; section line: protracted	
ver transmission line; pipeline	
n; dam with lock	
netery; building	[]
dmill; water well; spring	≿ o
e shaft; adit or cave; mine, quarry; gravel pit	∠ ∠
npground; picnic area; U. S. location monument	*
ns; cliff dwelling	L
orted surface: strip mine, lava; sand	
tours: index; intermediate; supplementary	
hymetric contours: index; intermediate	
aam, lake: perennial; intermittent	\sim
ids, large and small; falls, large and small	
a to be submerged; marsh, swamp	
d subject to controlled inundation; woodland	 And all the period and the set of any may period with the set of a set of the set of the set of
ub; mangrove	
hard; vineyard	

A pamphlet describing topographic maps is available on request



WITH SUPPLEMENTARY CONTOURS AT 10-METER INTERVALS

^{123°00&#}x27; EUGENE, OREGON N4400-W12300/30X60 1980