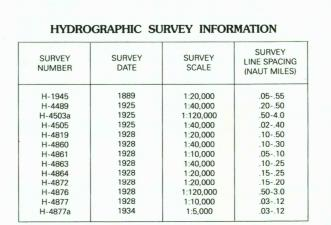
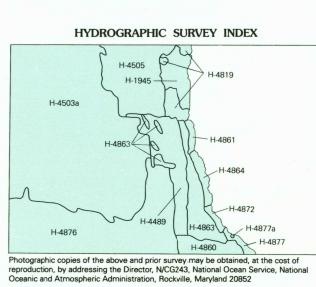



30X60 MINUTE SERIES (TOPOGRAPHIC-BATHYMETRIC)

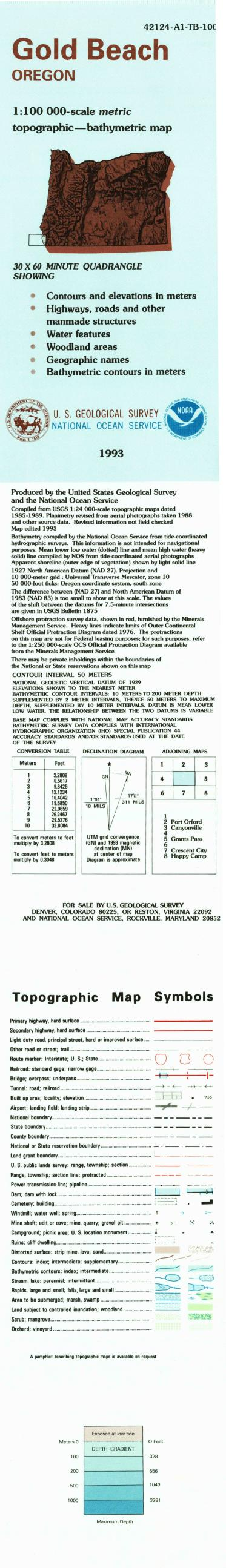








1:100 000-scale metric

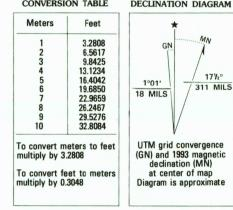


30 X 60 MINUTE QUADRANGLE SHOWING

- Water features



CONTOUR INTERVAL 50 METERS



F	Primary highway, hard surface
5	Secondary highway, hard surface
ι	ight duty road, principal street, hard or improved surface
(Other road or street; trail
ł	Route marker: Interstate; U. S.; State
1	Railroad: standard gage; narrow gage
1	Bridge; overpass; underpass
•	Tunnel: road; railroad
I	Built up area; locality; elevation
1	Airport; landing field; landing strip
1	National boundary
;	State boundary
1	County boundary
1	National or State reservation boundary
	Land grant boundary
	U. S. public lands survey: range, township; section
	Range, township; section line: protracted
	Power transmission line; pipeline
	Dam; dam with lock
	Cemetery; building
	Windmill; water well; spring
	Mine shaft; adıt or cave; mine, quarry; gravel pit
	Campground; picnic area; U. S. location monument
	Ruins; cliff dwelling
	Distorted surface: strip mine, lava; sand
	Contours: index; intermediate; supplementary
	Bathymetric contours: index; intermediate
	Stream, lake: perennial; intermittent
	Rapids, large and small; falls, large and small
	Area to be submerged; marsh, swamp
	Land subject to controlled inundation; woodland
	Scrub; mangrove
	Orchard; vineyard
	Ul cilal u, villeydi U

