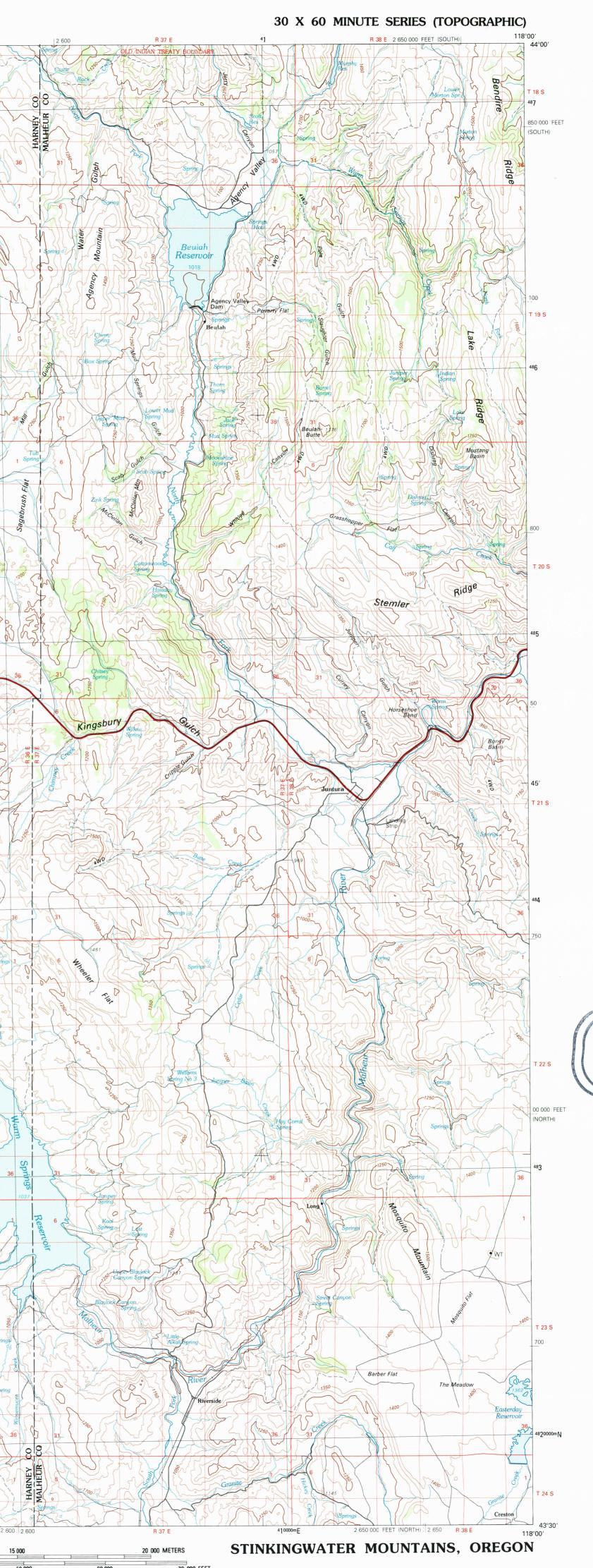
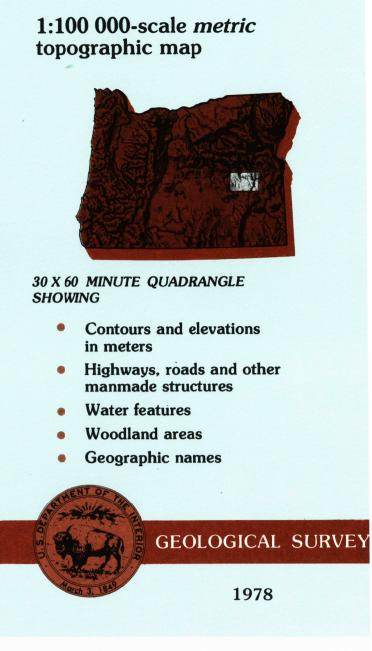


STINKINGWATER MOUNTAINS, OREGON



## **Stinkingwater Mountains** OREGON



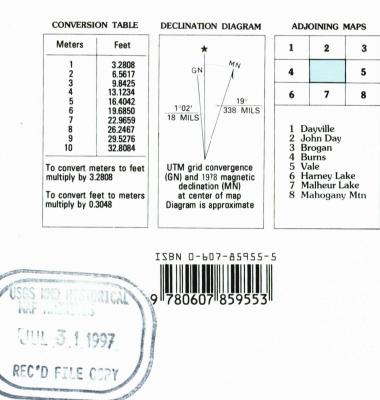
Produced by the United States Geological Survey Compiled from USGS 1:24 000 and 62: 500-scale topographic maps dated 1959–1974. Planimetry revised from aerial photographs taken 1974 and other source data Revised information not field checked North American Datum of 1927(NAD 27). Projection and 10 000-meter grid: Universal Transverse Mercator, zone 11 50 000-foot ticks: Oregon coordinate system south and north zones

The values of the shift between NAD 27 and North American Datum of 1983 (NAD 83) for 7.5-minute intersections are obtainable from National Geodetic Survey NADCON software There may be private inholdings within the boundaries of the National or State reservations shown on this map

CONTOUR INTERVAL 50 METERS SUPPLEMENTARY CONTOUR INTERVAL 10 METERS NATIONAL GEODETIC VERTICAL DATUM OF 1929 ELEVATIONS SHOWN TO THE NEAREST METER

THIS MAP COMPLIES WITH NATIONAL MAP ACCURACY STANDARDS

## FOR SALE BY U.S. GEOLOGICAL SURVEY, P.O. BOX 25286, DENVER, COLORADO, 80225



## Topographic Map Symbols

Primary highway, hard surface		
Secondary highway, hard surface		
Light duty road, principal street, hard or improved surface		-
Other road or street; trail		
Route marker: Interstate; U. S.; State	$\bigcirc $	3
Railroad: standard gage; narrow gage		
Bridge; overpass; underpass	→ <del>   </del>	÷
Tunnel: road; railroad		$\rightarrow$
Built up area; locality; elevation		
Airport; landing field; landing strip	maghen .	
National boundary		
State boundary		
County boundary		
National or State reservation boundary	<u> </u>	
Land grant boundary		
U. S. public lands survey: range, township; section		
Range, township; section line: protracted		
Power transmission line; pipeline		
Dam; dam with lock		
Cemetery; building	[====]	•
Windmill; water well; spring	ž c	<b>)</b>
Mine shaft; adit or cave; mine, quarry; gravel pit		${\times}$
Campground; picnic area; U. S. location monument	1	-
Ruins; cliff dwelling	l	
Distorted surface: strip mine, lava; sand		
Contours: index; intermediate; supplementary	<i></i>	
Bathymetric contours: index; intermediate		-
Stream, lake: perennial; intermittent	$\sim$	~ ~
Rapids, large and small; falls, large and small	30-#-	
Area to be submerged; marsh, swamp		
Land subject to controlled inundation; woodland	A DEC AND AND ADDRESS OF ADDRESS ADDRE	
Scrub; mangrove		200
Orchard; vineyard		

A pamphlet describing topographic maps is available on request

