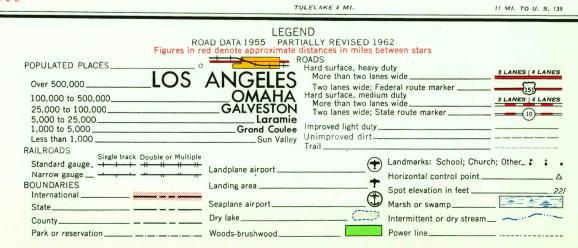
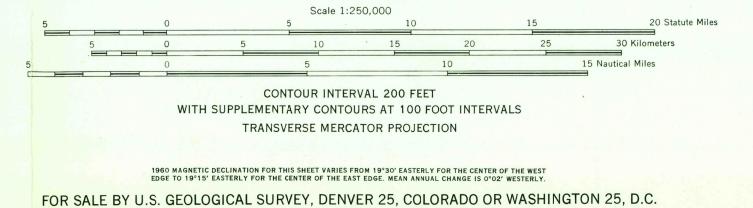
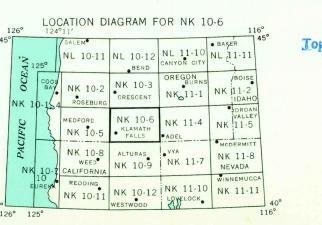


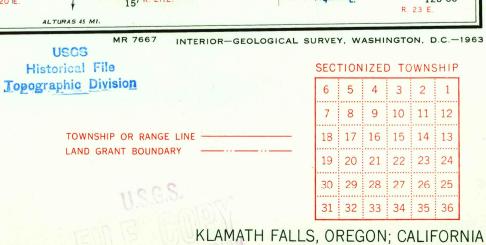
Prepared by the Army Map Service (BEART), Corps of Engineers, U.S. Army, Washington, D.C. Compiled in 1955 by photogrammetric methods. Horizontal and vertical control by USGS, USC&GS and USFS. Aerial photography 1953. Photography field annotated in 1955. Limited revision by U.S. Geological Survey 1962

100,000-foot grid based on Oregon coordinate system, south zone 10,000-meter Universal Transverse Mercator grid ticks, zone 10,









1955 LIMITED REVISION 1962