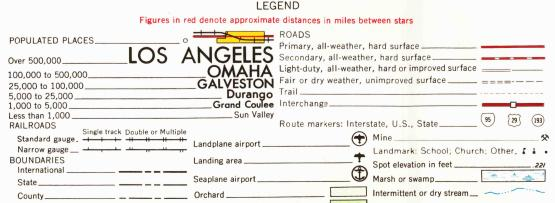
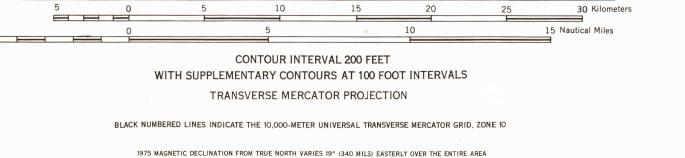


Prepared by the Defense Mapping Agency Topographic Center (TPCBEPM), Washington, D.C. Compiled in 1956 by photogrammetric methods and from USGS quadrangles, 1:48,000 and 1:62,500, 1943–1952. Photographs field annotated 1955. Revised by the U.S. Geological Survey in 1976 from aerial photographs taken 1975.

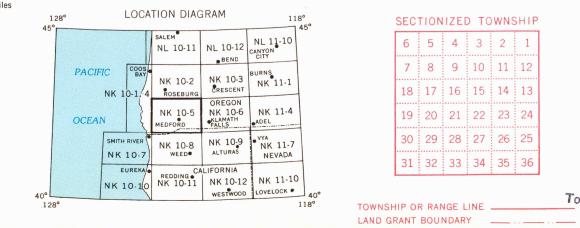
Location of geodetic control established by government agencies is shown on corresponding Geodetic Control Diagram

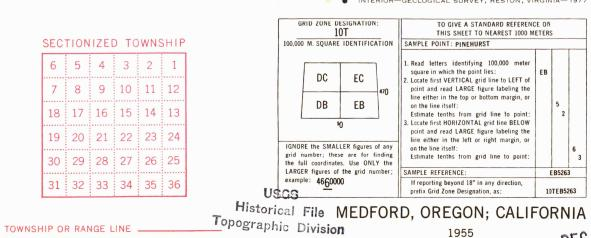


Park or reservation \_\_\_\_\_ \_ ..... Woods-brushwood \_\_



FOR SALE BY U.S. GEOLOGICAL SURVEY, DENVER, COLORADO 80225, OR RESTON, VIRGINIA 22092





REVISED 1976