



1:100 000-scale metric topographic map of **Bradford**



30 X 60 MINUTE QUADRANGLE SHOWING

- Contours and elevations in meters
- Highways, roads and other manmade structures
- Water features Woodland areas
- Geographic names




Produced by the United States Geological Survey Compiled from USGS 1:24 000-scale topographic maps dated 1966–1973. Planimetry revised from aerial photographs taken 1977 and other source data. Revised information not field checked. Map edited 1980 Projection and 10 000-meter grid, zone 17: Universal Transverse Mercator 25 000-foot grid ticks based on Pennsylvania coordinate

system, north zone 1927 North American Datum To place on the predicted North American Datum 1983 move the projection lines 3 meters south and 22 meters west There may be private inholdings within the boundaries of the National or State reservations shown on this map

CONTOUR INTERVAL 20 METERS
NATIONAL GEODETIC VERTICAL DATUM OF 1929
ELEVATIONS SHOWN TO THE NEAREST METER

THIS MAP COMPLIES WITH NATIONAL MAP ACCURACY STANDARDS



FOR SALE BY U. S. GEOLOGICAL SURVEY RESTON, VIRGINIA 22092

Topographic Map Symbols

Other road or street; trail Route marker: Interstate; U. S.; State.. Windmill; water well; spring..... Ruins; cliff dwelling..... Distorted surface: strip mine, lava; sand.....

A pamphlet describing topographic maps is available on request