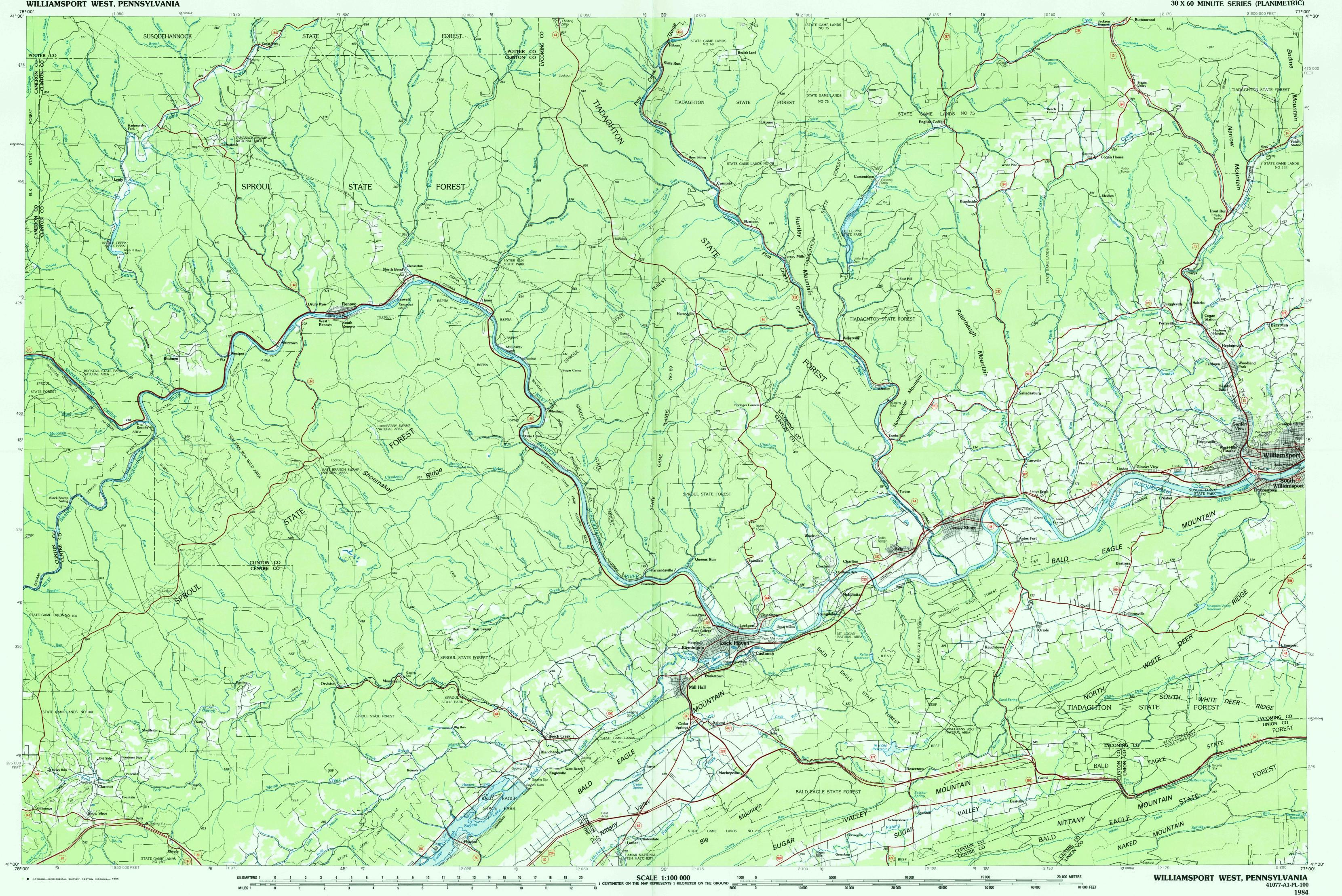
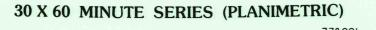
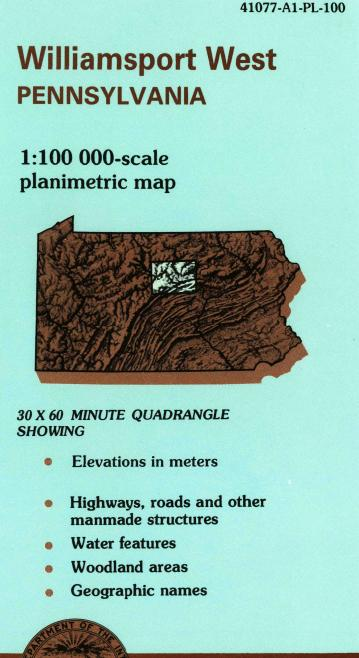
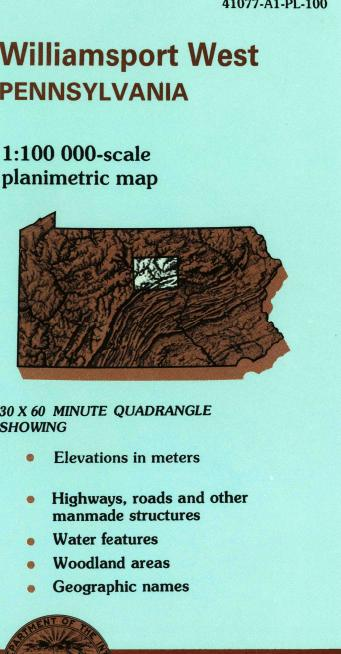
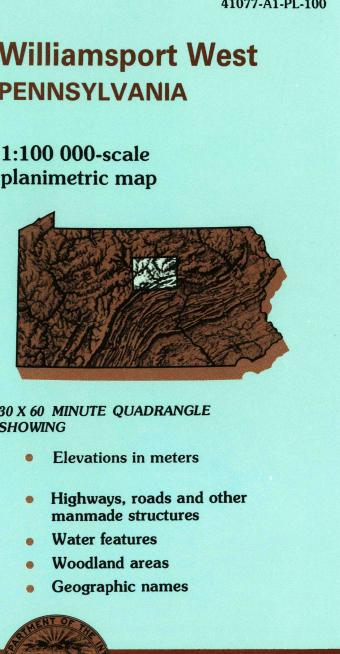
WILLIAMSPORT WEST, PENNSYLVANIA











GEOLOGICAL SURVEY THE AT 1984 Produced by the United States Geological Survey Compiled from USGS 1:24 000-scale topographic maps dated 1971–1973. Planimetry revised from aerial photographs taken 1976–1980 and other source data. Revised information not field checked. Map edited 1984

projection lines 5 meters south and 25 meters west There may be private inholdings within the boundaries of the National or State reservations shown on this map

NATIONAL GEODETIC VERTICAL DATUM OF 1929 ELEVATIONS SHOWN TO THE NEAREST METER

CONVERSION TABLE

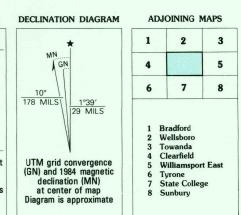
3.2808 6.5617 9.8425 13.1234 16.4042 19.6850 22.9659 26.2467 29.5276 32.8084 To convert meters to feet multiply by 3.2808 To convert feet to meters multiply by 0.3048 UTM grid convergence (GN) and 1984 magnetic declination (MN) at center of map Diagram is approximate

Topographic

Primary highway, hard surface Secondary highway, hard surface Light duty road, principal street, hard Other road or street; trail Route marker: Interstate; U. S.; Stat Railroad: standard gage; narrow gage Bridge; overpass; underpass..... Tunnel: road; railroad..... Built up area; locality; elevation Airport; landing field; landing strip.... National boundary..... State boundary..... County boundary..... National or State reservation bounda Land grant boundary..... U. S. public lands survey: range, tow Range, township; section line: protra Power transmission line; pipeline..... Dam; dam with lock..... Cemetery; building Windmill; water well; spring..... Mine shaft; adit or cave; mine, quarr Campground; picnic area; U. S. locati Ruins; cliff dwelling..... Distorted surface: strip mine, lava; s Contours: index; intermediate; suppl Bathymetric contours: index; interme Stream, lake: perennial; intermittent. Rapids, large and small; falls, large an Area to be submerged; marsh, swam Land subject to controlled inundation Scrub; mangrove..... Orchard; vineyard

Projection and 10 000-meter grid, zone 18: Universal Transverse Mercator. 25 000-foot grid ticks based on Pennsylvania coordinate system, north zone. 1927 North American Datum To place on the predicted North American Datum 1983 move the

THIS MAP COMPLIES WITH NATIONAL MAP ACCURACY STANDARDS



FOR SALE BY U.S. GEOLOGICAL SURVEY **RESTON, VIRGINIA 22092**

Man	Cymhola
c Map	Symbols
rd or improved surface	
ate	\square \square \square
ge	
90	
	\rightarrow
	• 155
	
dary	
wnship; section	
racted	
	· · · · · · · · · · · · · · · · · · ·
rry; gravel pit	
ation monument	¥ 🛪 🔺
	A
sand	
plementary	
mediate	0
nt and small	D+ D+
ano shan	alle and alle
on; woodland	
	A Start Start

A pamphlet describing topographic maps is available on request