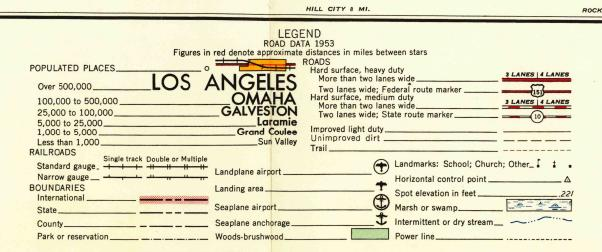
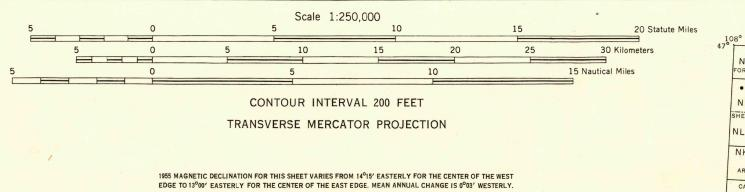
Prepared by the Army Map Service (ASSX), Corps of Engineers, U. S. Army, Washington, D. C. Compiled in 1955 by photogrammetric methods and from South Dakota, 1:20,000, 1:24,000 and 1:125,000, USGS, 1906-1953. Planimetric detail revised by photo-planimetric methods. Horizontal and vertical control by USC&GS, USGS and CE. Photography field annotated 1953. 100,000-foot grids based on South Dakota coordinate system, north and south zones 10,000-meter Universal Transverse Mercator grid ticks, zone 13, shown in blue

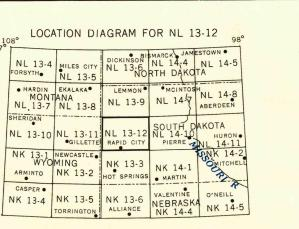


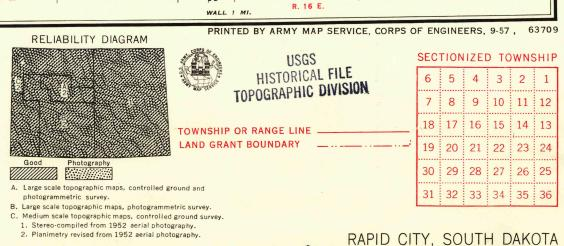
HILL CITY 8 MI.



FOR SALE BY U. S. GEOLOGICAL SURVEY, DENVER 2, COLORADO OR WASHINGTON 25, D. C.

4 MI. TO SOUTH DAKOTA 40





SEPT 12,1957