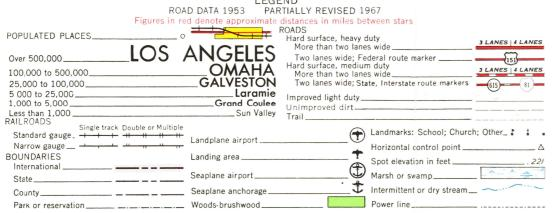
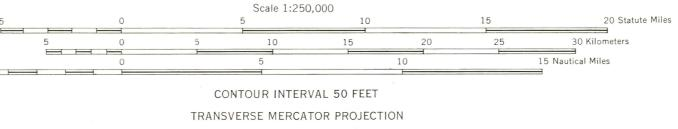


Army, Washington, D.C. Compiled in 1954 by photogrammetric methods. Aerial photography 1952. Horizontal and vertical control by USGS and USC&GS. Photography field annotated 1953. Limited revision by U.S. Geological Survey 1967.

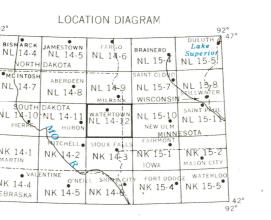
100,000-foot grids based on South Dakota coordinate system, north and south zones, and Minnesota coordinate system, south zone 10,000-meter Universal Transverse Mercator grid ticks, zone 14, shown



Approximate road alinement



1965 MAGNETIC DECLINATION FROM TRUE NORTH FOR THIS SHEET VARIES FROM 9½° (170 MILS) EASTERLY FOR THE CENTER OF THE WEST EDGE TO 8° (140 MILS) EASTERLY FOR THE CENTER OF THE EAST EDGE. FOR SALE BY U. S. GEOLOGICAL SURVEY, DENVER, COLORADO 80225 OR RESTON, VIRGINIA 22092



USGS Historical File Topographic Division

WATERTOWN, SOUTH DAKOTA, MINNESOTA 1953 LIMITED REVISION 1967