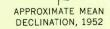



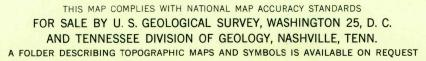
Polyconic projection. 1927 North American datum 10,000-foot grid based on Tennessee coordinate system

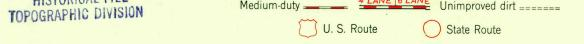












TENNESSEE

QUADRANGLE LOCATION

MILAN, TENN. N3552.5-W8845/7.5

1952

MAY 21 1953 2645