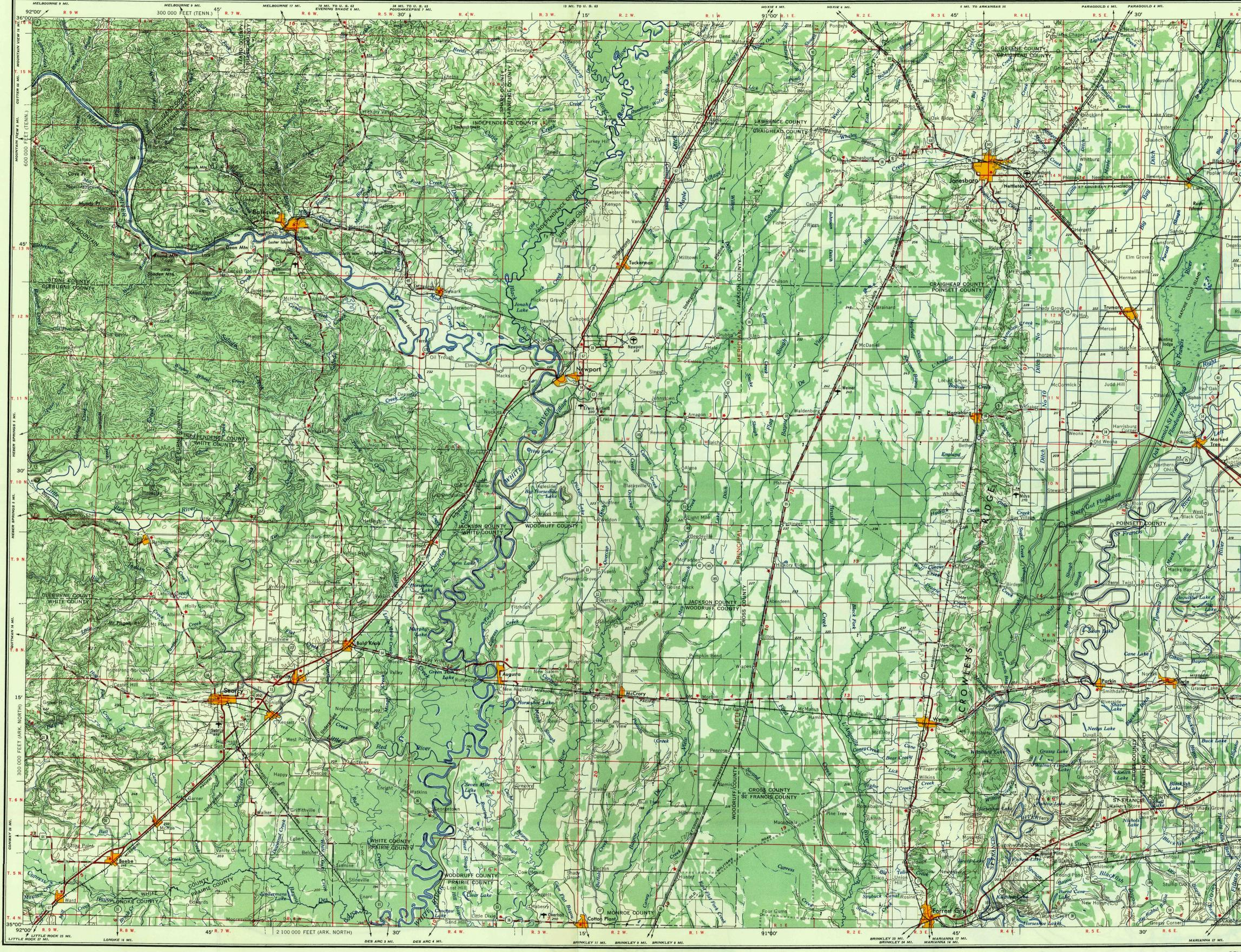
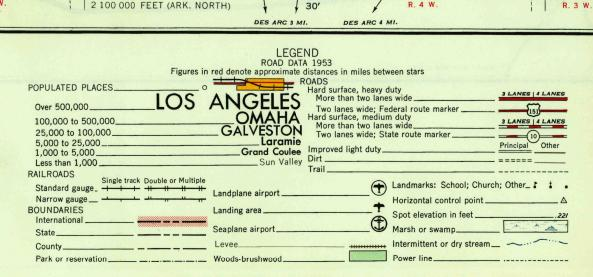
WESTERN UNITED STATES 1:250,000



Prepared by the Army Map Service (AMTV), Corps of Engineers, U. S. Army, Washington, D. C. Compiled in 1954 by photogrammetric (multiplex) methods and from United States Quadrangles, 1:31,680, 1:62,500, and 1:125,000, U. S. Geological Survey and Mississippi River Commission, edition 1891–1954; and County Highway Maps, revised 1949–53. Planimetric detail revised by photo-planimetric methods. Horizontal and vertical control by USC&GS, USGS, and CE. Map field checked 1953.



MEMPHIS

 5
 0
 5
 10
 15
 20 Statute Miles

 5
 0
 5
 10
 15
 20
 25
 30 Kilometers

 5
 0
 5
 10
 15
 20
 25
 30 Kilometers

 5
 0
 5
 10
 10
 15
 20
 25
 30 Kilometers

 5
 0
 5
 10
 Nautical Miles
 5
 10 Nautical Miles

 CONTOUR INTERVAL 100 FEET

 WITH SUPPLEMENTARY CONTOURS AT 50 FOOT INTERVALS

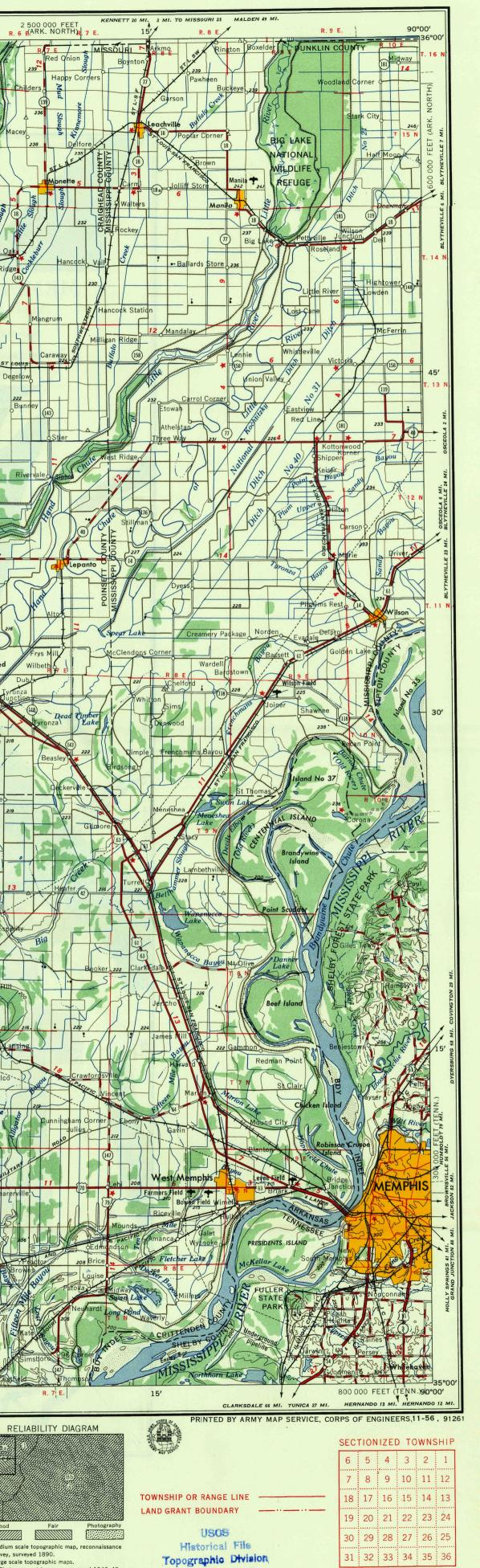
 TRANSVERSE MERCATOR PROJECTION

 NORTH ZONE, AND TENNESSEE COORDINATE SYSTEM, NORTH ZONE, AND TENNESSEE COORDINATE SYSTEM

 1955 MAGNETIC DECLINATION FOR THIS SHEET VARIES FROM 6°30' EASTERLY FOR THE CENTER OF THE WEST EDGE TO 5°30' EASTERLY FOR THE CENTER OF THE CENTER OF THE WEST EDGE TO 5°30' EASTERLY FOR THE CENTER OF THE EAST EDGE. MEAN ANNUAL CHANGE IS 0°01' WESTERLY.

FOR SALE BY U.S. GEOLOGICAL SURVEY, DENVER 2, COLORADO OR WASHINGTON 25, D.C.

LOCATION DIAGRAM FOR NI 15-3 86°				
KANSAS NJ 157 JOPLIN	MISSOURI NJ 15-8 • Springfiel	NJ 15-9	SILL -	ND NJ 16-8 KENTUCKY
NJ 15-10 OKLA	NJ 15-11	POPLAR BLUFF NJ 15-12	NJ (16-10	NJ 16-11 NASHVILLE
FORT SMITH NI 15-1	ARKANSAS NI 15-2 RUSSELL	NI 15-3	NI 16-1 TENNESS	COLUMBIA NI 16-2 EE
MCALESTER NI 15-4	LITTLE ROCK	HELENA M	SSISSIPPI NI 16-4 TUPELO	ALABAMA NI 16-5 gadsden
TEXARKANA NI 15-7	NI 15-8	NI 15-9 GREENWOOD	WEST POINT	BIRMINGHAM NI 16-8



NI 15-3

A. Medium scale topographic map, reconnaissance survey, surveyed 1890.
B. Large scale topographic maps.
a. Photograpmetric survey, surveyed 1942–43.
b. Controlled ground survey, revised 1935–53.
1. Stereo-compiled from 1949 aerial photography.
2. Planimetry revised from 1937–50 aerial photography.

MEMPHIS, TENN.; ARK.; MO.

DEC 20 1956 Printed by GMS for GS (3000)