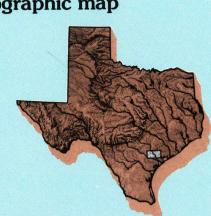


28097-E1-TM-100


Goliad **TEXAS**

1:100 000-scale metric topographic map



30 X 60 MINUTE QUADRANGLE SHOWING

- Contours and elevations
- in meters
- Highways, roads and other manmade structures
- Water features Woodland areas
- Geographic names



Produced by the United States Geological Survey Compiled from USGS 1:24 000-scale topographic maps dated 1960-1964. Planimetry revised from aerial

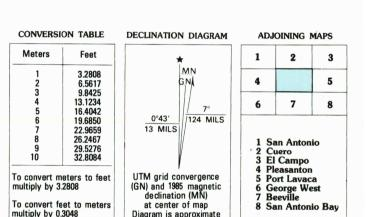
photographs taken 1981 -1983 and other source data. Revised information not field checked. Map edited 1985 1927 North American Datum (NAD 27). Projection and 10 000-meter-grid: Universal Transverse Mercator, zone 14 25 000-foot grid ticks: Texas coordinate system south central zone

The difference between NAD 27 and North American Datum of 1983 (NAD 83) is too small to show at this scale. The values of the shift between the datums for 7.5-minute intersections are given in USGS Bulletin 1875

There may be private inholdings within the boundaries of the National or State reservations shown on this map

CONTOUR INTERVAL 5 METERS
NATIONAL GEODETIC VERTICAL DATUM OF 1929 ELEVATIONS SHOWN TO THE NEAREST METER

THIS MAP COMPLIES WITH NATIONAL MAP ACCURACY STANDARDS



FOR SALE BY U.S. GEOLOGICAL SURVEY
DENVER, COLORADO 80225, OR RESTON, VIRGINIA 22092

REC'D FILE COPY Topographic Map Symbols

AUG 27 1992

Light duty road, principal street, hard or improved surface... Other road or street; trail Route marker: Interstate; U. S.; State..... Railroad: standard gage; narrow gage.... Tunnel: road; railroad...... • 155 Built up area; locality; elevation...... Airport; landing field; landing strip.....

A pamphlet describing topographic maps is available on request