

Area covered by light-blue pattern is to be submerged 100,000-foot grids based on Texas coordinate system, central and north central zones

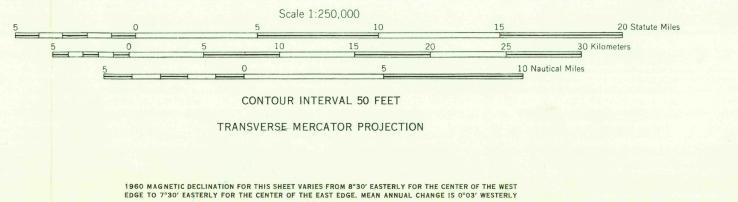
100,000 to 500,000 25,000 to 100,000 5,000 to 25,000 1,000 to 5,000 Less than 1,000 RAILROADS 10,000-meter Universal Transverse Mercator grid ticks, zone 15, shown in blue RAILROADS Single track Double or Multiple Standard gauge HHHHHH Landplane airport \_\_\_\_ Narrow gauge \_\_\_\_ 

County; Parish \_\_\_\_\_ Seaplane anchorage \_\_\_\_

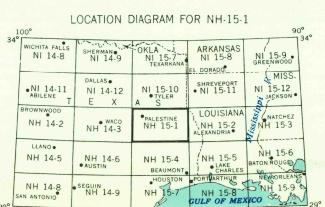
Park or reservation \_\_\_\_\_ Woods-brushwood \_\_\_\_\_


Approximate road alinement

\_\_\_\_\_ Intermittent or dry stream\_\_ \_\_\_\_



FOR SALE BY U.S. GEOLOGICAL SURVEY, DENVER 25, COLORADO OR WASHINGTON 25, D.C.





AUG 2 1 1964