
WESTERN UNITED STATES 1:250,000



Prepared by the U.S. Army Topographic Command (TPCKCSX), Washington, D.C. Compiled in 1962 by photogrammetric methods. Aerial photography 1957-58. Photography field annotated 1959. Revised by U.S. Geological Survey, 1969.

100,000-foot grids based on Texas coordinate system, south central zone 10,000-meter Universal Transverse Mercator grid ticks, zone 13, shown in blue

Location of geodetic control established by government agencies is shown on corresponding 1:250,000-scale Geodetic Control Diagram

 Figures in red denote approximate distances in miles between stars

 POPULATED PLACES

 Over 500,000
 LOS ANGELES

 100,000 to 500,000
 OMAHAA

 25,000 to 100,000
 GALVESTON

 5,000 to 25,000
 Grand Coule

 1,000 to 5,000
 Grand Coule

 Less than 1,000
 Sun Valley

 RAILROADS
 Single track Double or Multiple

 Over 500,000
 OMAHA
 Sec.

 100,000 to 500,000
 OMAHA
 Ligh

 25,000 to 100,000
 GALVESTON
 Fair

 5,000 to 25,000
 Laramie
 Inte

 1,000 to 5,000
 Grand Coulee
 Fair

 Less than 1,000
 Single track Double or Multiple
 Sun Valley

 Narrow gauge
 H
 H
 H

 BOUNDARIES
 Landing area
 Seaplane airport

 State
 Seaplane airport
 Windmill

County _____ Windmill____

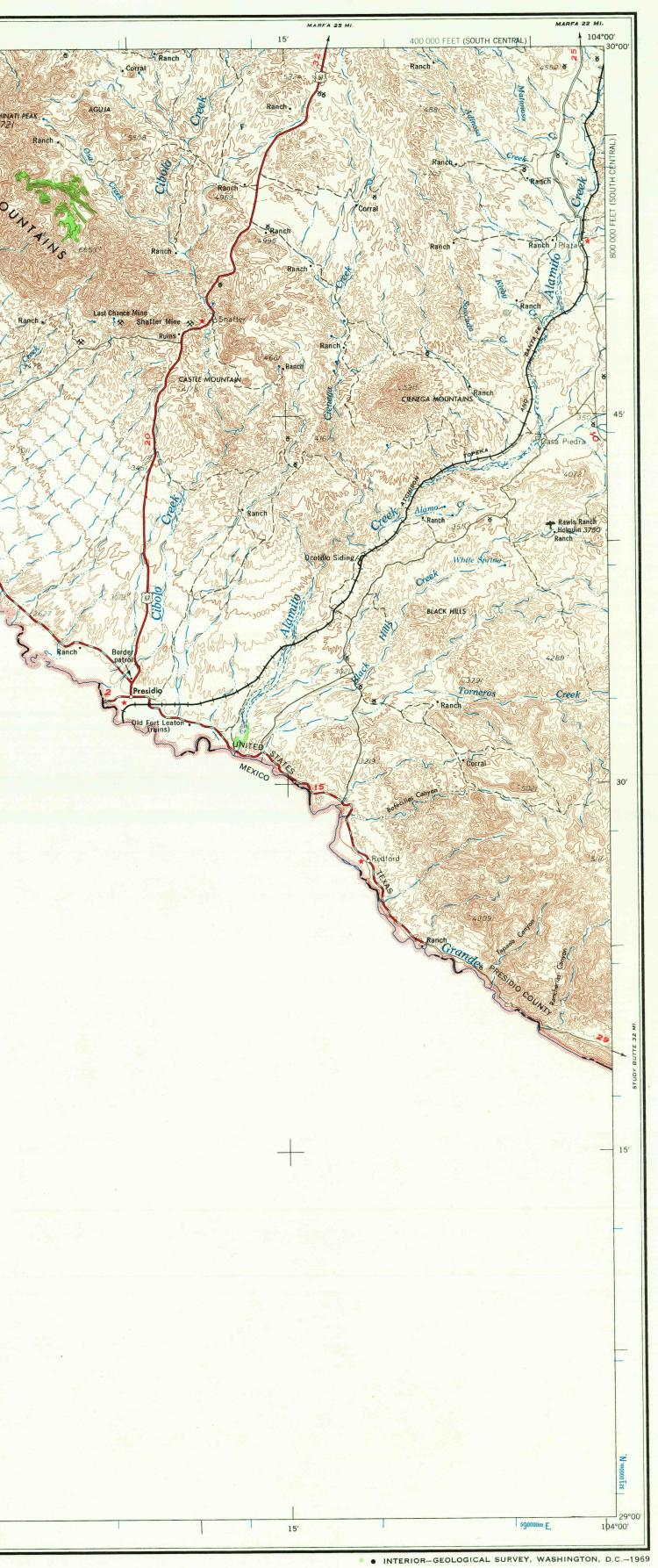
Park or reservation _____ ____ Woods-brushwood _____

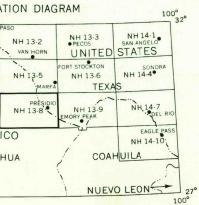
•

Landmark: School; Church; Other_ 🕻 🛔 🔹 Spot elevation in feet ______ 22/ Marsh or swamp _____ Intermittent or dry stream_____ _____ Power line _____ --•---•--

	PRESIDIO		
15'	105°00'	45'	CANDELARIA 10 MI. Revidased Ranch
			e de la companya de l
SENTRAL) 15'	105°00'	45'	30'
5 5 5 FOR S	Scale 1:250,000 0 5 10 15 20 0 5 10 15 20 0 5 10 15 20 0 5 10 CONTOUR INTERVAL 100 FEET WITH SUPPLEMENTARY CONTOURS AT 50 FOOT INTE TRANSVERSE MERCATOR PROJECTION 1965 MAGNETIC DECLINATION FROM TRUE NORTH FOR THIS SHEET VARIES FROM 11½° (200 FOR THE CENTER OF THE WEST EDGE TO 11° (200 MILS) EASTERLY FOR THE CENTER OF SALE BY U.S. GEOLOGICAL SURVEY, DENVER, COLORADO 80225, OR W	MILS) EASTERLY THE EAST EDGE	22° LOCAT 32° ARIZ! NEW MEXICO: ELPAG DOUGLAS SONORA MEXICO CHIHUAHI 22° 10°









PRESIDIO, TEXAS 1959 REVISED 1969

6625 FEB 1 9 1970