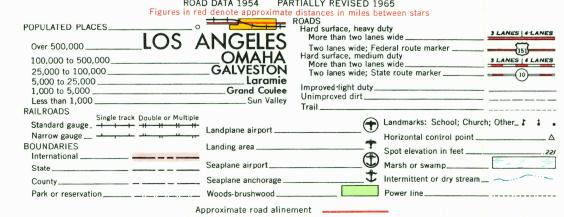




10,000-meter Universal Transverse Mercator grid ticks, zone 14, shown



TRANSVERSE MERCATOR PROJECTION 1960 MAGNETIC DECLINATION FOR THIS SHEET VARIES FROM 10°15' EASTERLY FOR THE CENTER OF THE WEST EDGE TO 9°30' EASTERLY FOR THE CENTER OF THE EAST EDGE. MEAN ANNUAL CHANGE IS 0°02' WESTERLY.

FOR SALE BY U. S. GEOLOGICAL SURVEY, DENVER, COLORADO 80225 OR RESTON, VIRGINIA 22092





WICHITA FALLS, TEXAS; OKLAHOMA 1954
LIMITED REVISION 1965