TREMONTON, UTAH-IDAHO 30X60 MINUTE SERIES (TOPOGRAPHIC) 1 850 000 FEET R 38 E 112°00′ 42°00′ CACHE CO POCATELLO VALLEY Point Lookout Mountains/ SPRING BAY GREATS A L T L A K E ELEVATION 1282 SEPTEMBER 1984 NATIONAL MIGRATORY BIRD REFUGE 41112-E1-TM-100

Tremonton

UTAH-IDAHO


1:100 000-scale *metric* topographic map




41112-E1-TM-100

30 X 60 MINUTE QUADRANGLE SHOWING

- Contours and elevations
- in metersHighways, roads and other
- manmade structures
- Water factories
- Water features
- Woodland areas





Produced by the United States Geological Survey
Compiled from USGS 1:24 000-scale topographic maps
dated 1955-1972. Planimetry revised from aerial
photographs taken 1984 and other source data
Revised information not field checked
Map edited 1989


Projection and 10 000-meter grid, zone 12
Universal Transverse Mercator
25 000-foot grid ticks based on Utah coordinate
system, north zone. 1927 North American Datum
To place on the predicted North American Datum 1983 move
the projection lines 12 meters north and 67 meters east

Where omitted land lines have not been established or are not shown because of insufficient data
There may be private inholdings within the boundaries of the National or State reservations shown on this map
CONTOUR INTERVAL 50 METERS

NATIONAL GEODETIC VERTICAL DATUM OF 1929 ELEVATIONS SHOWN TO THE NEAREST METER

THIS MAP COMPLIES WITH NATIONAL MAP ACCURACY STANDARDS

FOR SALE BY U.S. GEOLOGICAL SURVEY
DENVER, COLORADO 80225, OR RESTON, VIRGINIA 22092.





Topographic Map Symbols

opograpine map	Symbols
ary highway, hard surface	
ndary highway, hard surface	
duty road, principal street, hard or improved surface	
r road or street; trail	AND IN ME WE
e marker: Interstate; U. S.; State	
oad: standard gage; narrow gage	
e; overpass; underpass	++
el: road; railroad	
up area; locality; elevation	• 155
ort; landing field; landing strip	
nal boundary	,
boundary	
ty boundary	
onal or State reservation boundary	
grant boundary	
public lands survey: range, township; section	
e, township; section line: protracted	
er transmission line; pipeline	
dam with lock	0
etery; building	
mill; water well; spring	
shaft; adit or cave; mine, quarry; gravel pit	
oground; picnic area; U. S. location monument	¥ .
; cliff dwelling	
rted surface: strip mine, lava; sand	
ours: index; intermediate; supplementary	
ymetric contours: index; intermediate	
m, lake: perennial; intermittent	~
is, large and small; falls, large and small	D+ D+
to be submerged; marsh, swamp	- Alle Alle
subject to controlled inundation; woodland	CONTROL OF THE PROPERTY OF T
o; mangrove	
ard; vineyard	

A pamphlet describing topographic maps is available on request