

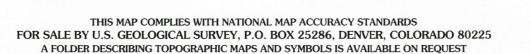
North American Datum of 1983 (NAD 83) is shown by dashed corner ticks The values of the shift between NAD 27 and NAD 83 for 7.5-minute intersections are obtainable from National Geodetic Survey NADCON software Non-National Forest System lands within the National Forest Inholdings may exist in other National or State reservations This map is not a legal land line or ownership document. Public lands are

subject to change and leasing, and may have access restrictions; check with local offices. Obtain permission before entering private lands Area covered by dashed light-blue pattern is subject to controlled inundation to 4900 feet

Landmark buildings verified 2000

UTM GRID AND 1998 MAGNETIC NORTH DECLINATION AT CENTER OF SHEET

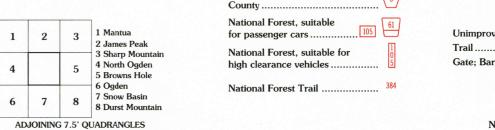
20% TOTAL RECOVERED FIBER

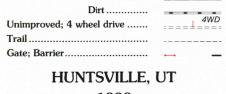


SUPPLEMENTARY CONTOUR INTERVAL 20 FEET

NATIONAL GEODETIC VERTICAL DATUM OF 1929

TO CONVERT FROM FEET TO METERS, MULTIPLY BY 0.3048





1998

Gravel

NIMA 3666 IV SE-SERIES V897