

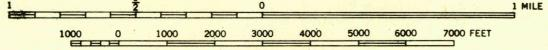
ROAD CLASSIFICATION

Topography by multiplex methods from aerial photographs taken 1951–2

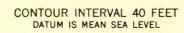
MAGNETIC NORTH

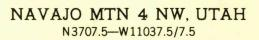
TRUE NORTH

APPROXIMATE MEAN DECLINATION, 1954









•