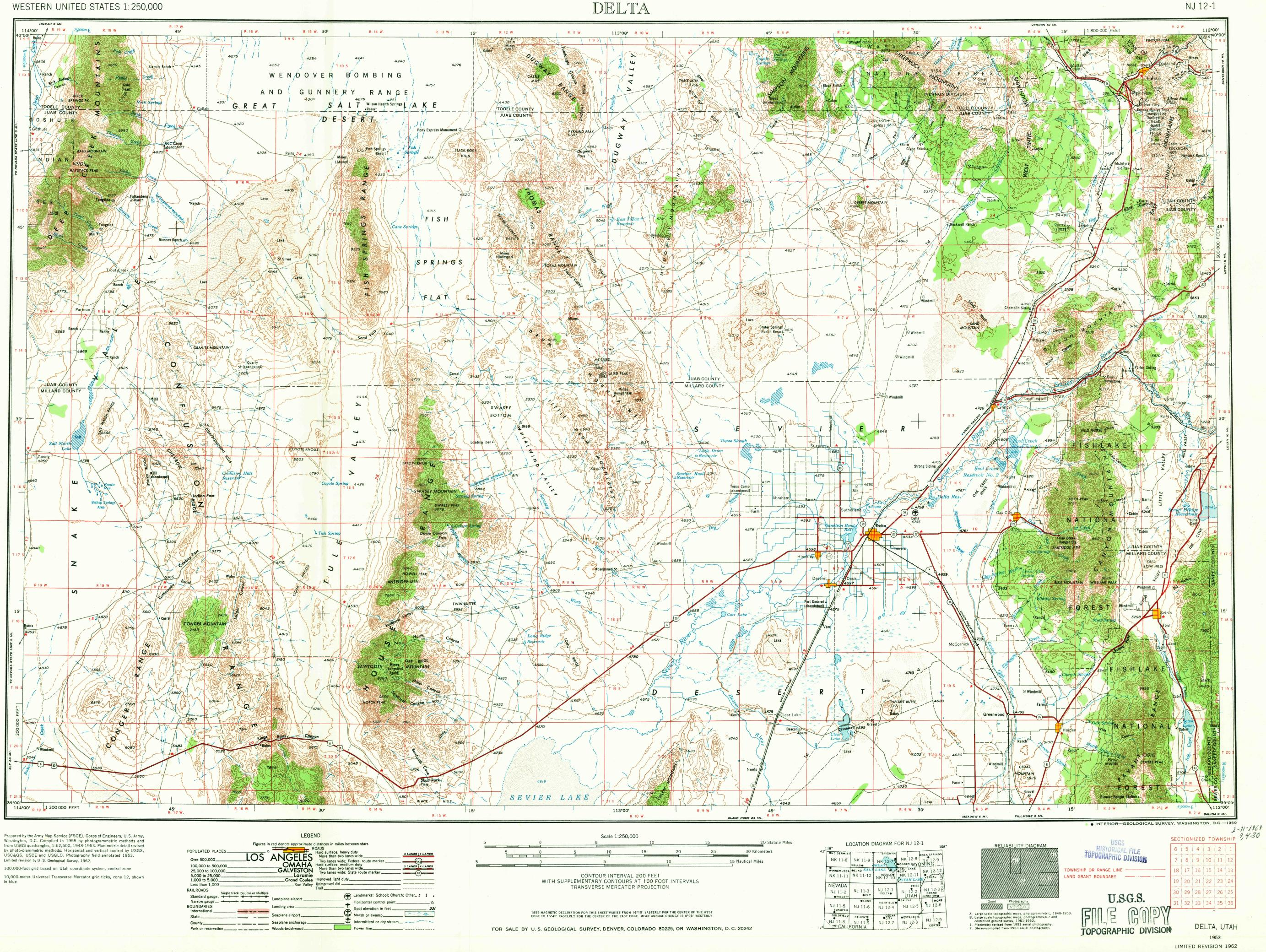
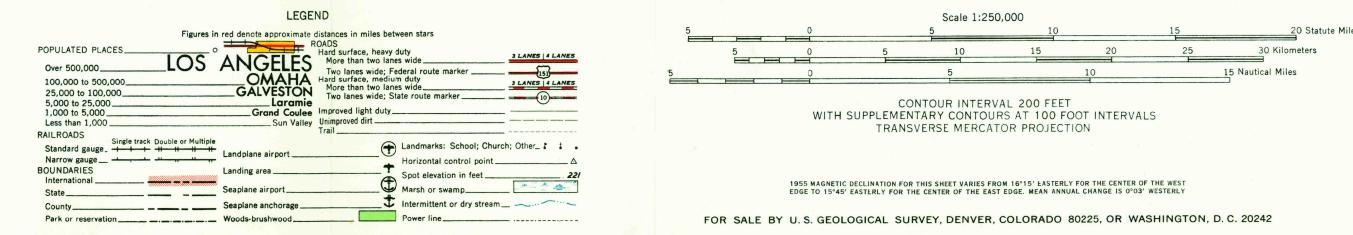
WESTERN UNITED STATES 1:250,000



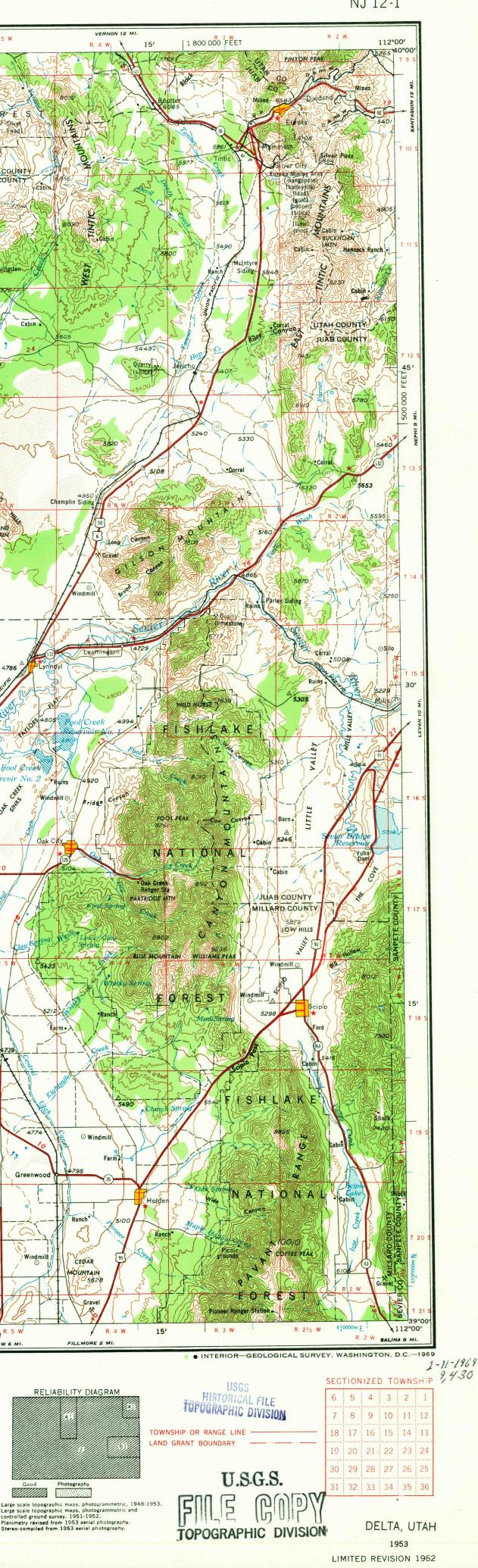
by photo-planimetric methods. Horizontal and vertical control by USGS, USC&GS, USCE and USGLO. Photography field annotated 1953. Limited revision by U. S. Geological Survey, 1962.

10,000-meter Universal Transverse Mercator grid ticks, zone 12, shown



DELTA

LOCATION DIAGRAM FOR NJ 12-1					-1 108°
42	MC DERMITT	[·····]	BRIGHAM		ROCK SPRINGS
	NK 11-8	NK 11-9 WELLS	NK 12-7	NK 12-8	NK 12-9
	WINNEMUCCA	OELKO SALT	LAKE W	SALT LAKE	NK 12-12
	NK 11-11	NK 11-12	NK 12-10	NK 12-11	VERNAL O
	NEVADA			PRICE	
	NJ 11-2 MILLETT	NJ 11-3	NJ 12-1 Delta	NJ 12-2 UTAH	NJ 12-3 8 GRAND
		• LUND	RICHFIELD	SALINA	MOAB
	NJ 11-5 TONOPAH	NJ 11-6	NJ 12-4	NJ 12-5	NJ 12-6
	GOLDFIELD	CALIENTE	CEDAR	ESCALANTE	
37°	NJ 11-8	NJ 11-9 FORNIA	NJ 12-7	NJ 12-8	NJ 12-9



FE