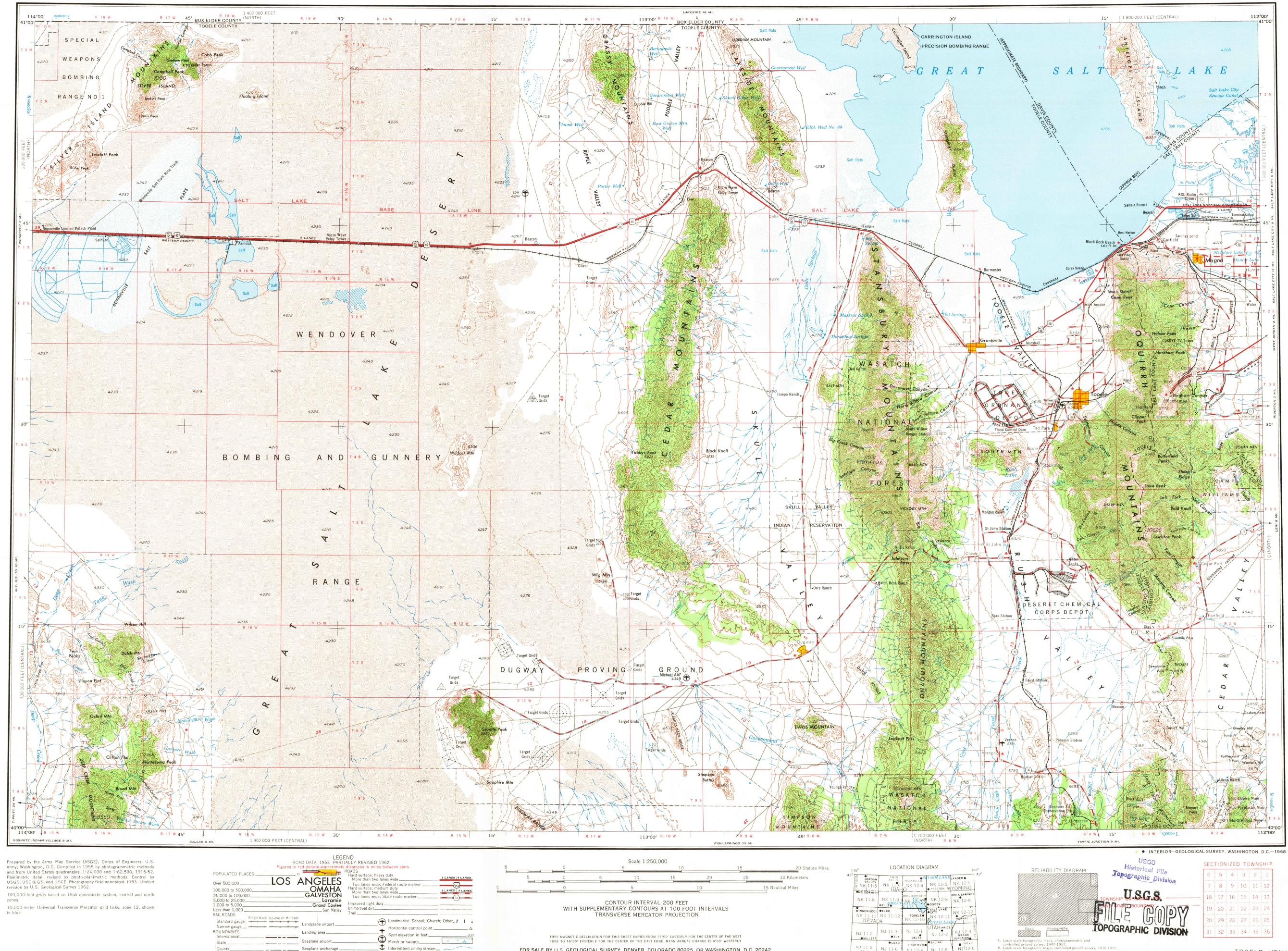

WESTERN UNITED STATES 1:250,000



10,000-meter Universal Transverse Mercator grid ticks, zone 12, shown in blue

| Figures in r POPULATED PLACES Over 500,000 100,000 to 500,000 25,000 to 100,000 5,000 to 25,000 1,000 to 5,000 Less than 1,000 RAILROADS Standard gauge_ H H H H H H H H H H H H H H H H H H H | ANGELES OMAHA GALVESTON Grand Coulee Sun Valley | ALLY REVISED 1962 distances in miles between stars ROADS Hard surface, heavy duty More than two lanes wide Two lanes wide; Federal route marker Hard surface, medium duty More than two lanes wide Two lanes wide; State route marker Improved light duty Unimproved dirt Trail Chandmarks: School; Church; Oth Horizontal control point | NES 4 LANES |
|--|---|--|---------------|
| International | Seaplane airport | (+) | ster stiller |
| County | Seaplane anchorage | Intermittent or dry stream_ 🗕 | |
| Park or reservation | Woods-brushwood | Power line | |

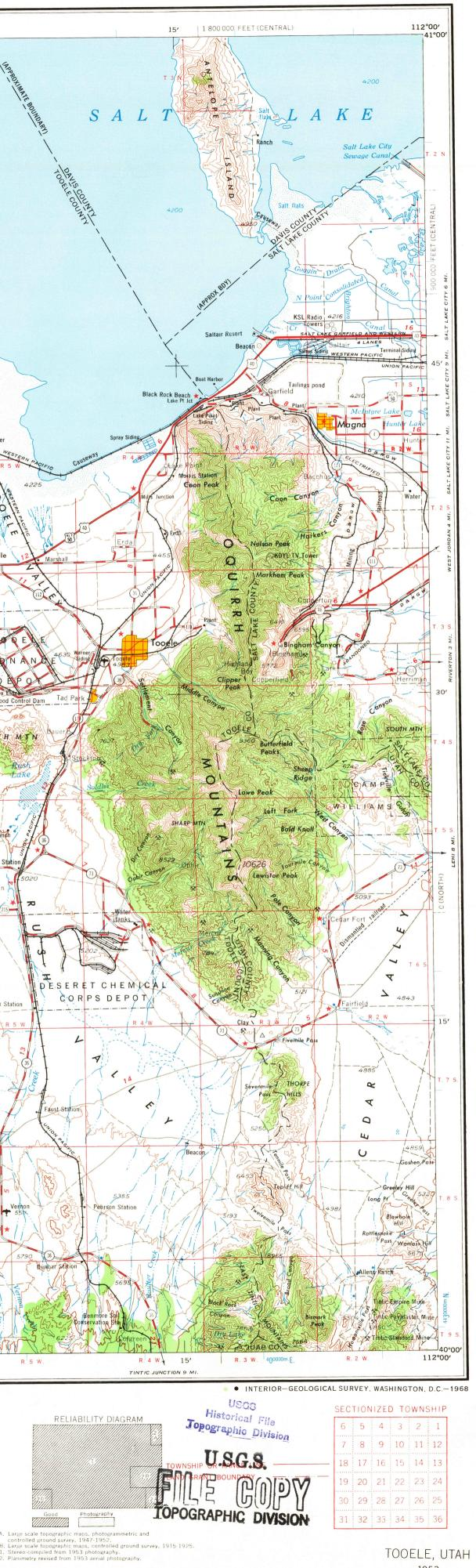
TOOELE



| TRANSVERSE | MERCATOR P | ROJECTION | |
|------------|------------|-----------|--|
| | | | |

FOR SALE BY U.S. GEOLOGICAL SURVEY, DENVER, COLORADO 80225, OR WASHINGTON, D.C. 20242

| JORDAN | TWIN FALLS | POCATELLO | EVIER LAKE | |
|--------------------|------------------|---------------------|----------------------|----------------------------------|
| NK 11-5 | NK 11-6 | NK 12-4 | NK 12-5 PRESTON W | NK 12-6 YOMING |
| MC DERMITT | | BRIGHAM CITY | | ROCK SPRINGS |
| NK 11-8 | NK 11-9 | 1 | NK 12-8 Ogden | NK 12-9 |
| WINNEMUCCA | | N | SALT LAKE | NK 12-12 |
| NK 11-11 NEVAL | NK 11-12 DA | тооеle• NK 12-10 | NK 12-11 | VERNAL O |
| | | NI 10 1 | UTAHPRICE | |
| NJ 11-2 MILLETT | NJ 11-3 • Ely | NJ 12-1 Delta | NJ 12-2 | NJ 12-3 0 GRAND D JUNCTION |
| | • LUND | RICHFIELD | SALINA | MOAB |
| NJ 11-5 TONOPAH | NJ 11-6 | NJ 12-4 | NJ 12-5 | NJ 12-6 |





MAY 2 3 1969

5380

1953 LIMITED REVISION 1962