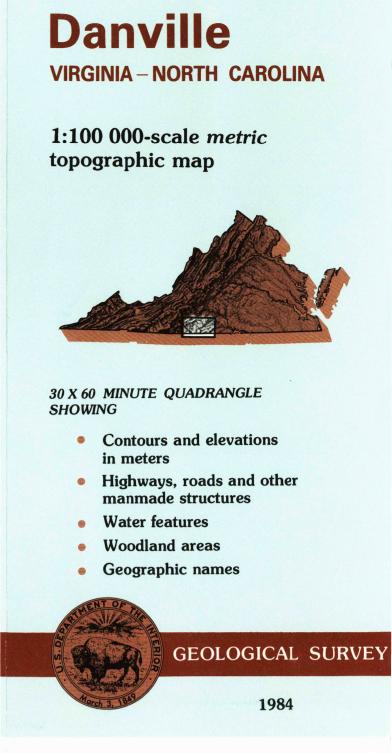



36079-E1-TM-100

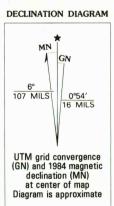


Produced by the United States Geological Survey in cooperation with Commonwealth of Virginia agencies and North Carolina Department of Natural Resources and Community Development Compiled from USGS 1:24 000-scale topographic maps dated 1964– 1979. Planimetry revised from aerial photographs taken 1978 and other source data. Revised information not field checked Map edited 1984 Projection and 10 000-meter grid, zone 17: Universal Transverse Mercator 25 000-foot grid ticks based on Virginia coordinate system, south zone, and North Carolina coordinate system 1927 North American Datum To place on the predicted North American Datum 1983 move the projection lines 11 meters south and 21 meters west There may be private inholdings within the boundaries of the National or State reservations shown on this map

CONTOUR INTERVAL 20 METERS NATIONAL GEODETIC VERTICAL DATUM OF 1929 EVEVATIONS SHOWN TO THE NEAREST METER


THIS MAP COMPLIES WITH NATIONAL MAP ACCURACY STANDARDS





AD	IOINING N	MAPS
1	2	3
4		5
6	7	8
2 3 4 5 6 7	Radford Roanoke Appomatt Galax South Bos Winston-S Greensbo Henderso	ston Salem ro

Topographic Map Symbols



A pamphlet describing topographic maps is available on request