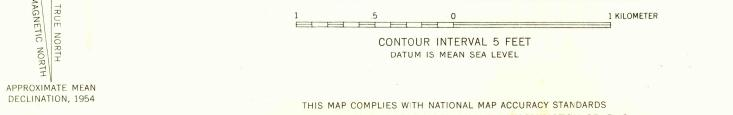

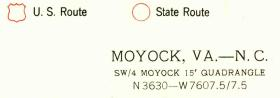


planetable surveys 1938–1939. Revised 1954

Polyconic projection. 1927 North American datum 10,000-foot grids based on Virginia coordinate system, south zone, and North Carolina coordinate system







1954

MAY 1 5 1956

1820

VIRGINI

QUADRANGLE LOCATION