Mapped, edited, and published by the Geological Survey in cooperation with the Bureau of Land Management and the U.S. Forest Service

Compiled from USGS 1:24 000 and 1:62 500-scale topographic maps dated 1962–1971. Planimetry revised from aerial photographs taken 1975 and other source data. Revised information not field checked. Map edited 1978

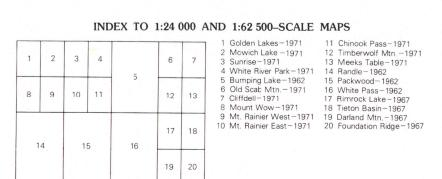
field checked. Map edited 1978


Projection and 10 000-meter grid, zone 10,
Universal Transverse Mercator
50 000-foot grid ticks based on Washington coordinate system,

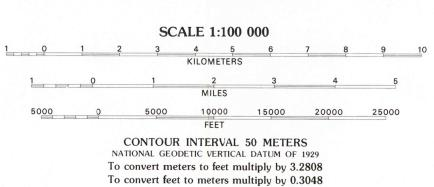
south zone
1927 North American datum

Dashed gray lines indicate protracted land lines


Boundaries as shown represent the proclamation or designated areas
There may be private inholding within these boundaries











MOUNT RAINIER, WASH.

NW/4 YAKIMA (NL 10-6) 1:250 000-SCALE MAP

N4630-W12100/30x60

1978