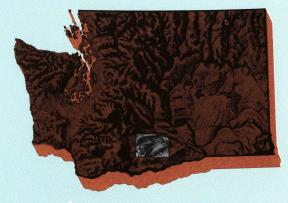



Toppenish washington

1:100 000-scale metric topographic map



30 X 60 MINUTE QUADRANGLE SHOWING

- Contours and elevations
- in meters
- Highways, roads and other manmade structures
- Water features
- Woodland areas
- Geographic names



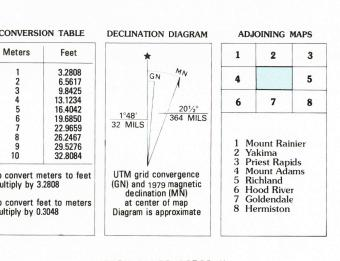
1979

Produced by the United States Geological Survey Compiled from USGS 1:24 000-scale topographic maps dated 1958–1975. Planimetry revised from aerial photographs taken 1975 and other source data. Revised information not field checked. Map edited 1979 North American Datum of 1927 (NAD 27). Projection and 10 000-meter grid: Universal Transverse Mercator, zone 10 25 000-foot ticks: Washington coordinate system, south zone The values of the shift between NAD 27 and North American Datum of 1983 (NAD 83) for 7.5-minute intersections are obtainable from National Geodetic Survey NADCON software There may be private inholdings within the boundaries of the National or State reservations shown on this map

CONTOUR INTERVAL 50 METERS SUPPLEMENTARY CONTOUR INTERVAL 10 METERS NATIONAL GEODETIC VERTICAL DATUM OF 1929 ELEVATIONS SHOWN TO THE NEAREST METER

THIS MAP COMPLIES WITH NATIONAL MAP ACCURACY STANDARDS

FOR SALE BY U.S. GEOLOGICAL SURVEY, P.O. BOX 25286, DENVER, COLORADO, 80225





Topographic Map Symbols

Primary highway, hard surface		
econdary highway, hard surface		
ight duty road, principal street, hard or improved surface		
Other road or street; trail		
Noute marker: Interstate; U. S.; State	()	$\neg \gamma$
Railroad: standard gage; narrow gage		
Bridge; overpass; underpass	++	 -
unnel: road; railroad		→ - ←
Built up area; locality; elevation		• 155
Airport; landing field; landing strip	umugalismu	
lational boundary		
State boundary		
County boundary		
National or State reservation boundary		
and grant boundary		
J. S. public lands survey: range, township; section		
Range, township; section line: protracted		
Power transmission line; pipeline		
Dam; dam with lock		
Cemetery; building	[]	
Vindmill; water well; spring	¥	0 0-
Mine shaft; adit or cave; mine, quarry; gravel pit	• →	× ×
Campground; picnic area; U. S. location monument	X	* •
Ruins; cliff dwelling		_
Distorted surface: strip mine, lava; sand		
Contours: index; intermediate; supplementary		
Bathymetric contours: index; intermediate		
Stream, lake: perennial; intermittent	_	
Rapids, large and small; falls, large and small	- H	
Area to be submerged; marsh, swamp		wite -
and subject to controlled inundation; woodland	THE RESERVE OF THE PARTY OF THE	
Scrub; mangrove		**************************************
Orchard; vineyard		

A pamphlet describing topographic maps is available on request