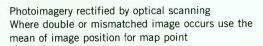
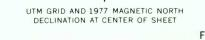


aerial photographs taken July 7, 1977

Projection and 10,000-foot grid ticks Washington coordinate system, south and north zones (Lambert conformal conic) 1000-meter Universal Transverse Mercator grid ticks, zone 11. 1927 North American datum



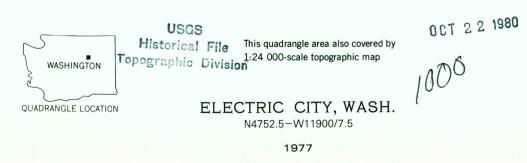


1°32′ 27 MILS

______21° _____373 MILS



1 KILOMETER



DMA 2179 I NE-SERIES V091

Ċ