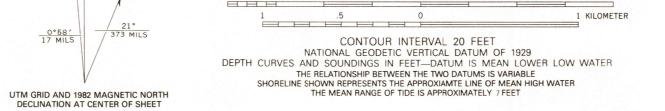


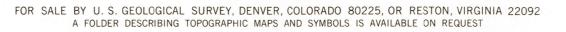
1950


taken 1980. Field checked 1980. Map edited 1982 Selected hydrographic data compiled from NOS/NOAA Chart 18500 (1980) and hydrographic surveys (1927) This information is not intended for navigational purposes Projection and 10,000-foot grid ticks: Washington coordinate system, south zone (Lambert conformal conic) 1000-meter Universal Transverse Mercator grid, zone 10 1927 North American Datum To place on the predicted North American Datum 1983 move the projection lines 25 meters north and 97 meters east as shown by dashed corner ticks There may be private inholdings within the boundaries of the National or State reservations shown on this map



/ 21° / 373 MILS

0°58'





1982 DMA 1179 III SE-SERIES V891