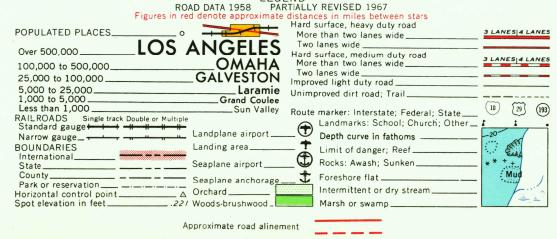
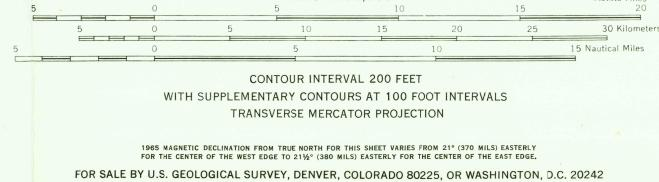
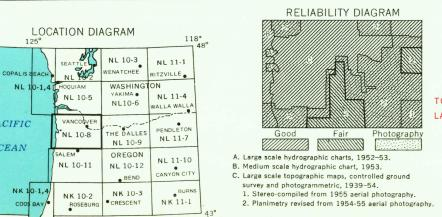



100,000-foot grids based on Oregon coordinate system, north zone, and

Washington coordinate system, south zone 10,000-meter Universal Transverse Mercator grid ticks, zone 10, shown in blue









USGS

3 17 16 15 14 13 20 21 22 23 24 30 29 28 27 26 25 31 32 33 34 35 36 Historical File VANCOUVER, WASHINGTON; OREGON Topographic Division

1958
LIMITED REVISION 1967