
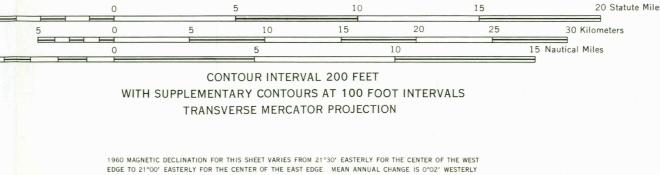


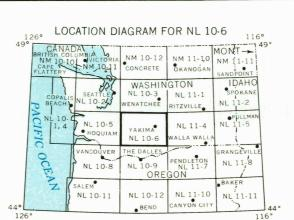
Prepared by the Army Map Service (KCDV), Corps of Engineers, U.S. Army, Washington, D.C. Compiled in 1959 by photogrammetric methods and from United States Quadrangles, 1:25,000, AMS, 1953. Planimetric detail revised by photo-planimetric methods. Horizontal and vertical control by USGS, USC&GS and CE. Photography field annotated 1958. Limited revision by U.S. Geological Survey 1963


100,000-foot grid based on Washington coordinate system, south zone 10,000-meter Universal Transverse Mercator grid ticks, zone 10, shown in blue

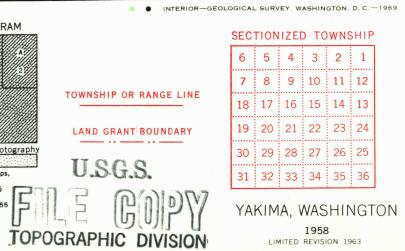




FOR SALE BY U.S. GEOLOGICAL SURVEY, DENVER, COLORADO 80225 OR WASHINGTON, D. C. 20242







LIMITED REVISION 1963

Historic

Topograph