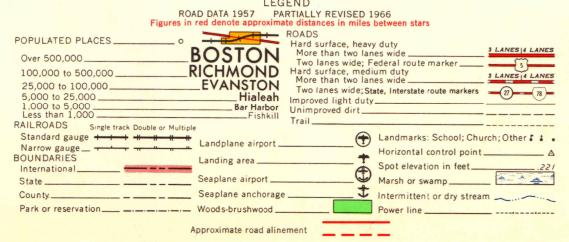
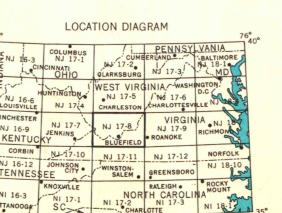


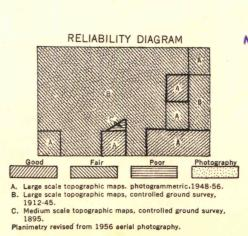
10,000-meter Universal Transverse Mercator grid ticks, zone 17, shown in blue



TRANSVERSE MERCATOR PROJECTION 1965 MAGNETIC DECLINATION FROM TRUE NORTH FOR THIS SHEET VARIES FROM $2\frac{1}{2}$ ° (40 MILS) WESTERLY FOR THE CENTER OF THE WEST EDGE TO 4° (70 MILS) WESTERLY FOR THE CENTER OF THE EAST EDGE.

FOR SALE BY U.S. GEOLOGICAL SURVEY, WASHINGTON, D.C. 20242





3700 s250 .U56 COPY. 4

BLUEFIELD, W.VA.; VA.; KY.