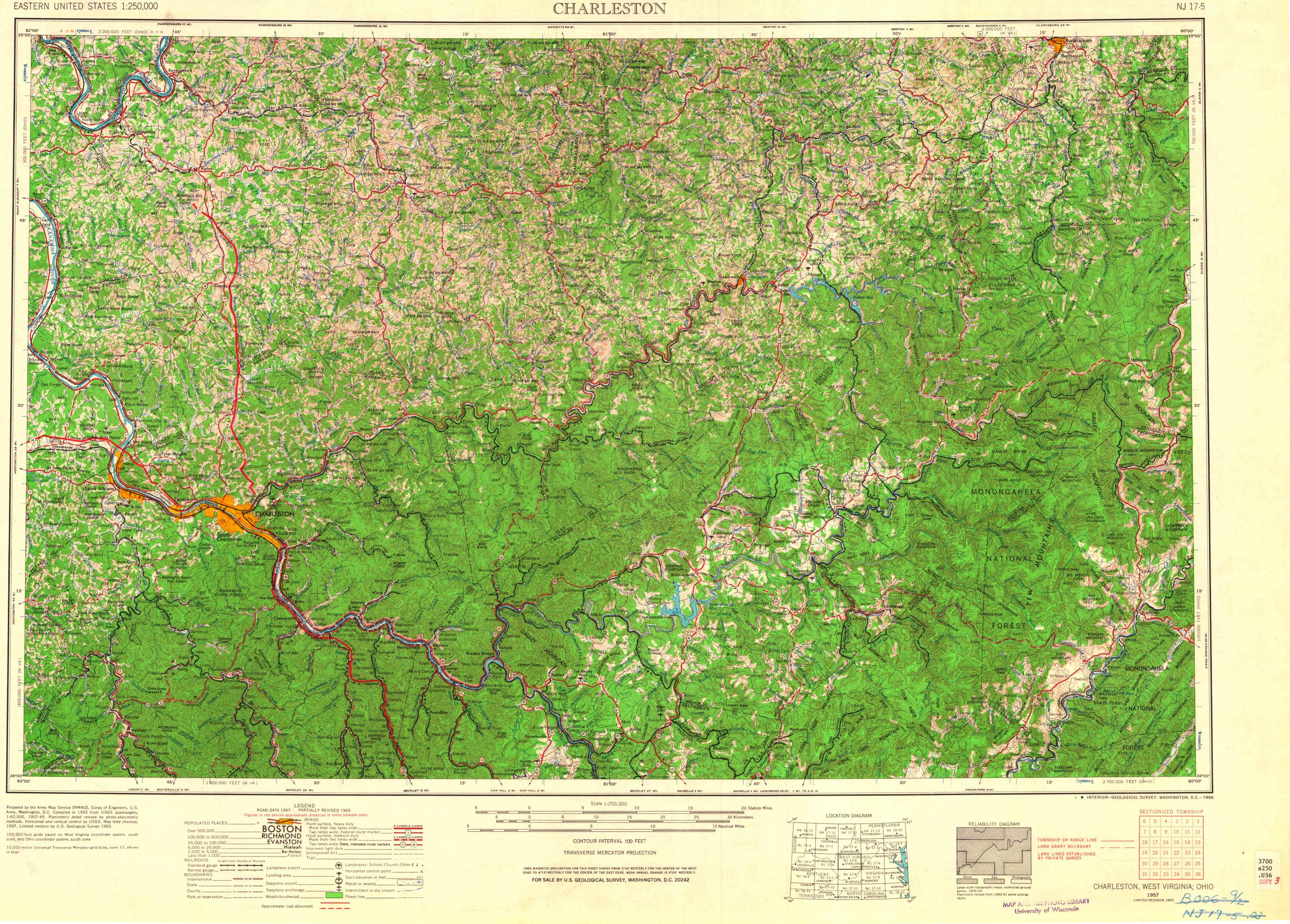

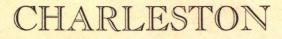
EASTERN UNITED STATES 1:250,000







B6° LOCATION DIAGRAM	1°
NK 16-12 MARION CANTON PENNSYLVANIA MUNCLE NK 17-10 NK 17-11 NK 17-12 NK 18-10	
COLUMBUS COLUMBUS COLUMBUS LUMBERLAND NJ 15-3 NJ 17-1 LU 17-2 LU 17-3 MJ 17-3 MJ 18-1 MJ 18-	•
NJ 16-6 HUNTINGTON WEST VIRCINIA WASHINGTON NJ 17-5 LOUISVILLE NJ 17/4 CHARLESTON NJ 17-6	
WINCHESTER NJ 16-9 NJ 17-7 JENKINS BLUEFJELD ROANOKE NJ 18 D-	
CORBIN NJ-17-10 NJ 17-11 NJ 17-12 NORFOLK	
TENNESSEE WWNSTON-SALEM. GREENSBORD	36

