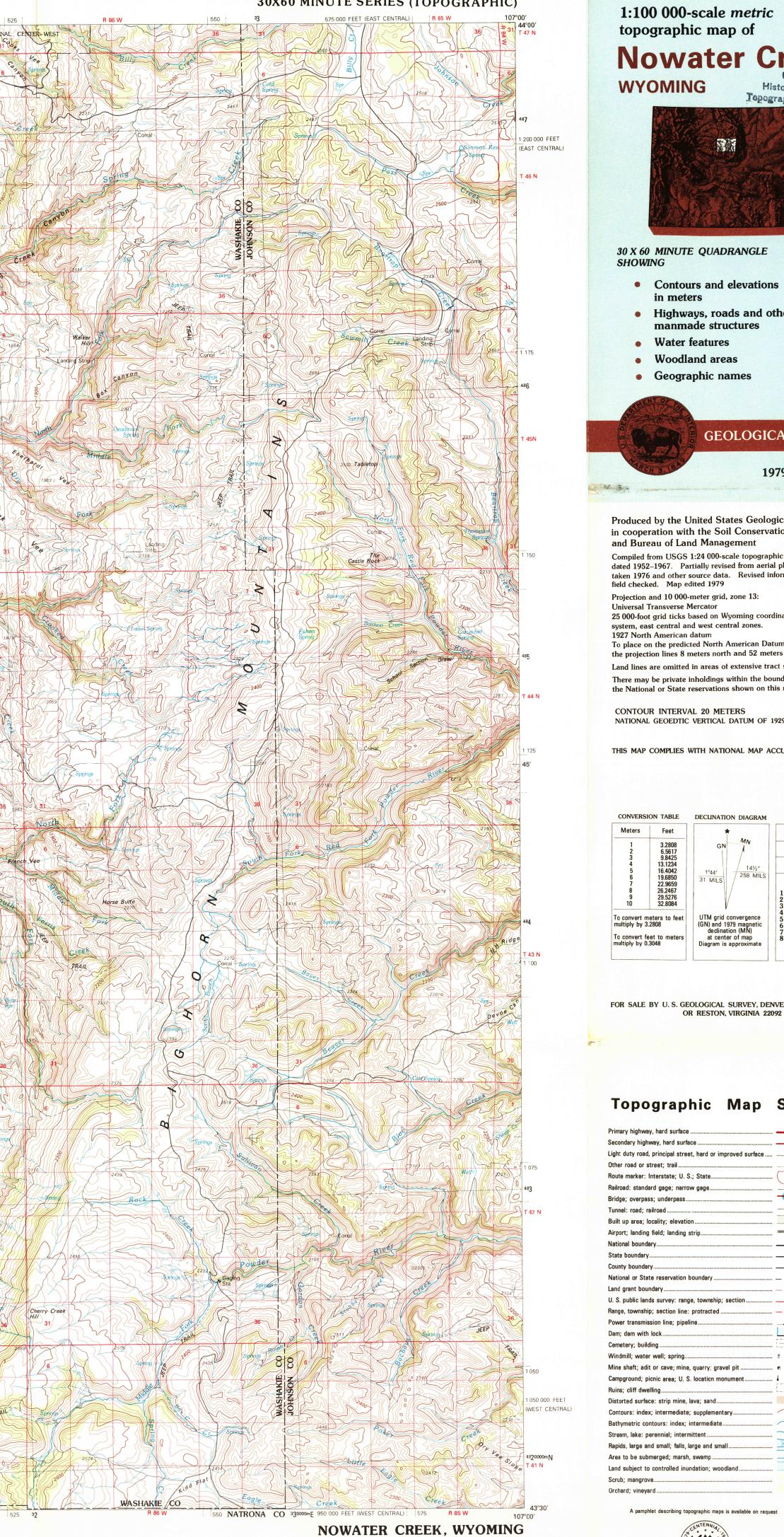


12 1 CENTIMETER ON THE MAP REPRESENTS 1 KILOMETER ON THE GROUND 12 CONTOUR INTERVAL 20 METERS

30X60 MINUTE SERIES (TOPOGRAPHIC)



20 000 METER

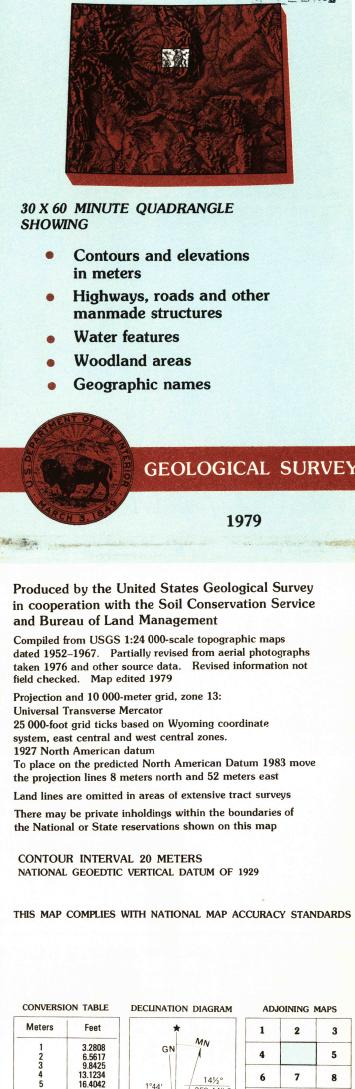
30 000


35 000

40 000

45 000

25 000





FOR SALE BY U.S. GEOLOGICAL SURVEY, DENVER, COLORADO 8022 OR RESTON, VIRGINIA 22092

Topographic Map Symbols

Primary highway, hard surface	
Secondary highway, hard surface	
Light duty road, principal street, hard or improved surface	
Other road or street; trail	
Route marker: Interstate; U. S.; State	\bigcirc
Railroad: standard gage; narrow gage	<u> </u>
Bridge; overpass; underpass	→ <u></u>
Tunnel: road; railroad	
Built up area; locality; elevation	
Airport; landing field; landing strip	and the second second
National boundary	
State boundary	
County boundary	
National or State reservation boundary	
Land grant boundary	
U. S. public lands survey: range, township; section	
Range, township; section line: protracted	
Power transmission line; pipeline	
Dam; dam with lock	
Cemetery; building	
Windmill; water well; spring	¥
Mine shaft; adit or cave; mine, quarry; gravel pit	
Campground; picnic area; U. S. location monument	¥.
Ruins; cliff dwelling	[]
Distorted surface: strip mine, lava; sand	
Contours: index; intermediate; supplementary	
Bathymetric contours: index; intermediate	
Stream, lake: perennial; intermittent	_0
Rapids, large and small; falls, large and small	<u></u>
Area to be submerged; marsh, swamp	
Land subject to controlled inundation; woodland	
Scrub; mangrove	
Orchard; vineyard	

A pamphlet describing topographic maps is available on reques

N4330-W10700/30x60 1979

