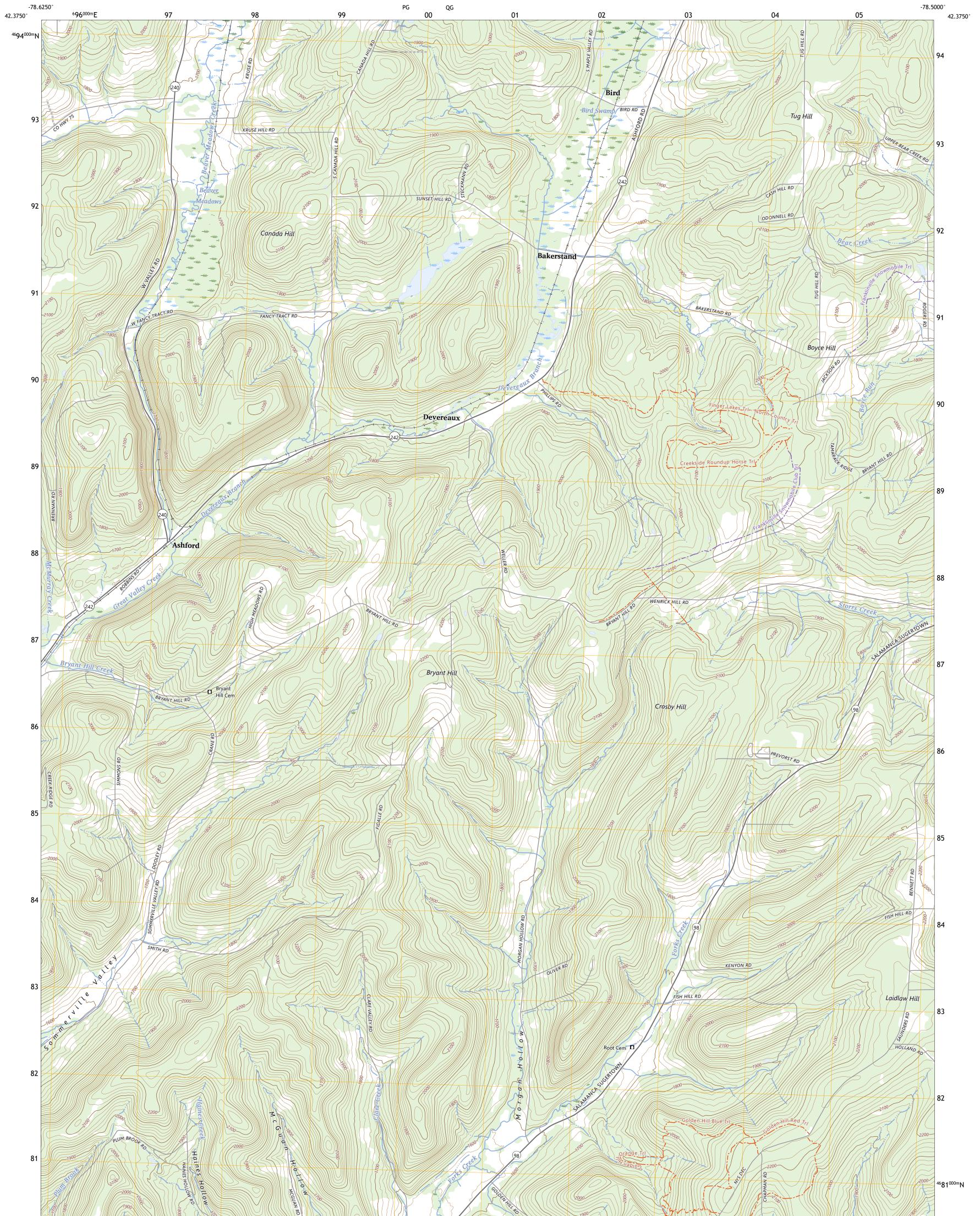



U.S. DEPARTMENT OF THE INTERIOR U.S. GEOLOGICAL SURVEY



ASHFORD QUADRANGLE NEW YORK - CATTARAUGUS COUNTY 7.5-MINUTE SERIES



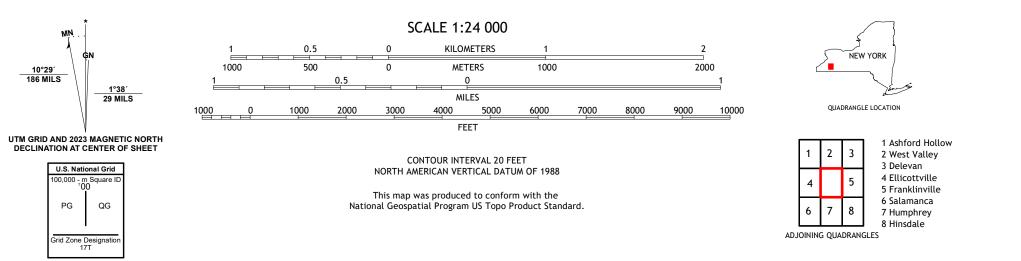


Produced by the United States Geological Survey North American Datum of 1983 (NAD83) World Geodetic System of 1984 (WGS84). Projection and 1 000-meter grid:Universal Transverse Mercator, Zone 17T This map is not a legal document. Boundaries may be generalized for this map scale. Private lands within government reservations may not be shown. Obtain permission before entering private lands.

.....NAIP, October 2017 - December 2017U.S. Census Bureau, 2016GNIS, 1980 - 2019National Hydrography Dataset, 2002 - 2022National Elevation Dataset, 2019 ources; see metadata file 2021 - 2022 Imagery.... Roads..... Names..... Hydrography..... Contours.... Boundaries... ...Multiple sources; National Wetlands Wetlands... ..FWS 1985 Inventory

MN

10°29′ 186 MILS





ASHFORD, NY

2023

