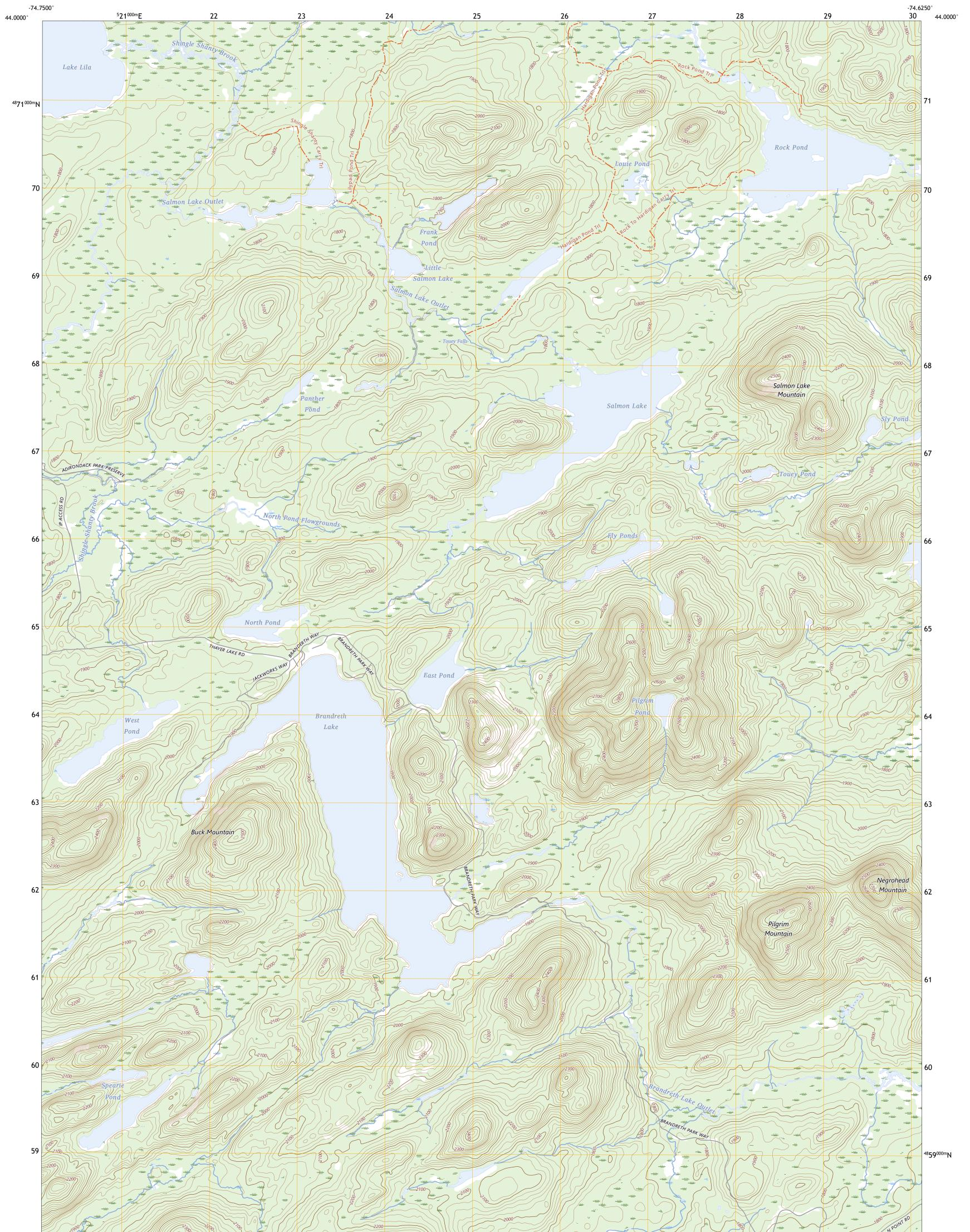
Science for a changing world U.S. DEPARTMENT OF THE INTERIOR U.S. GEOLOGICAL SURVEY



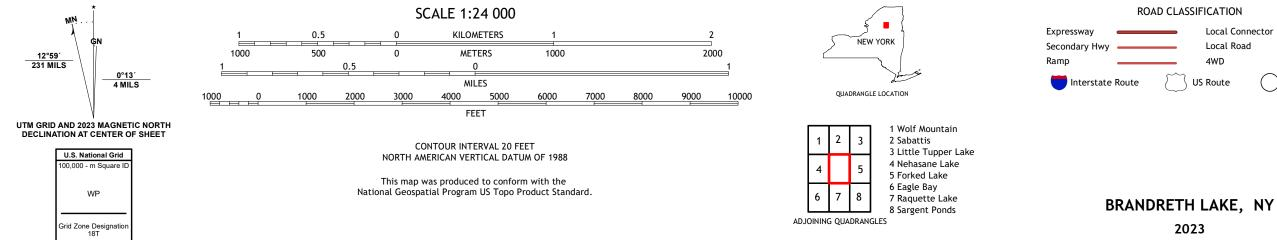
BRANDRETH LAKE QUADRANGLE NEW YORK - HAMILTON COUNTY 7.5-MINUTE SERIES






**Produced by the United States Geological Survey** North American Datum of 1983 (NAD83) World Geodetic System of 1984 (WGS84). Projection and 1 000-meter grid:Universal Transverse Mercator, Zone 18T This map is not a legal document. Boundaries may be generalized for this map scale. Private lands within government reservations may not be shown. Obtain permission before entering private lands.

.....NAIP, September 2017 - December 2017 U.S. Census Bureau, 2016 ......GNIS, 1980 - 2019 ......National Hydrography Dataset, 2004 - 2020 .....National Elevation Dataset, 1998 .....Multiple sources; see metadata file 2021 - 2022 Imagery.... Roads..... Names..... 2009 Wetlands... ..FWS National Wetlands Inventory





2023

