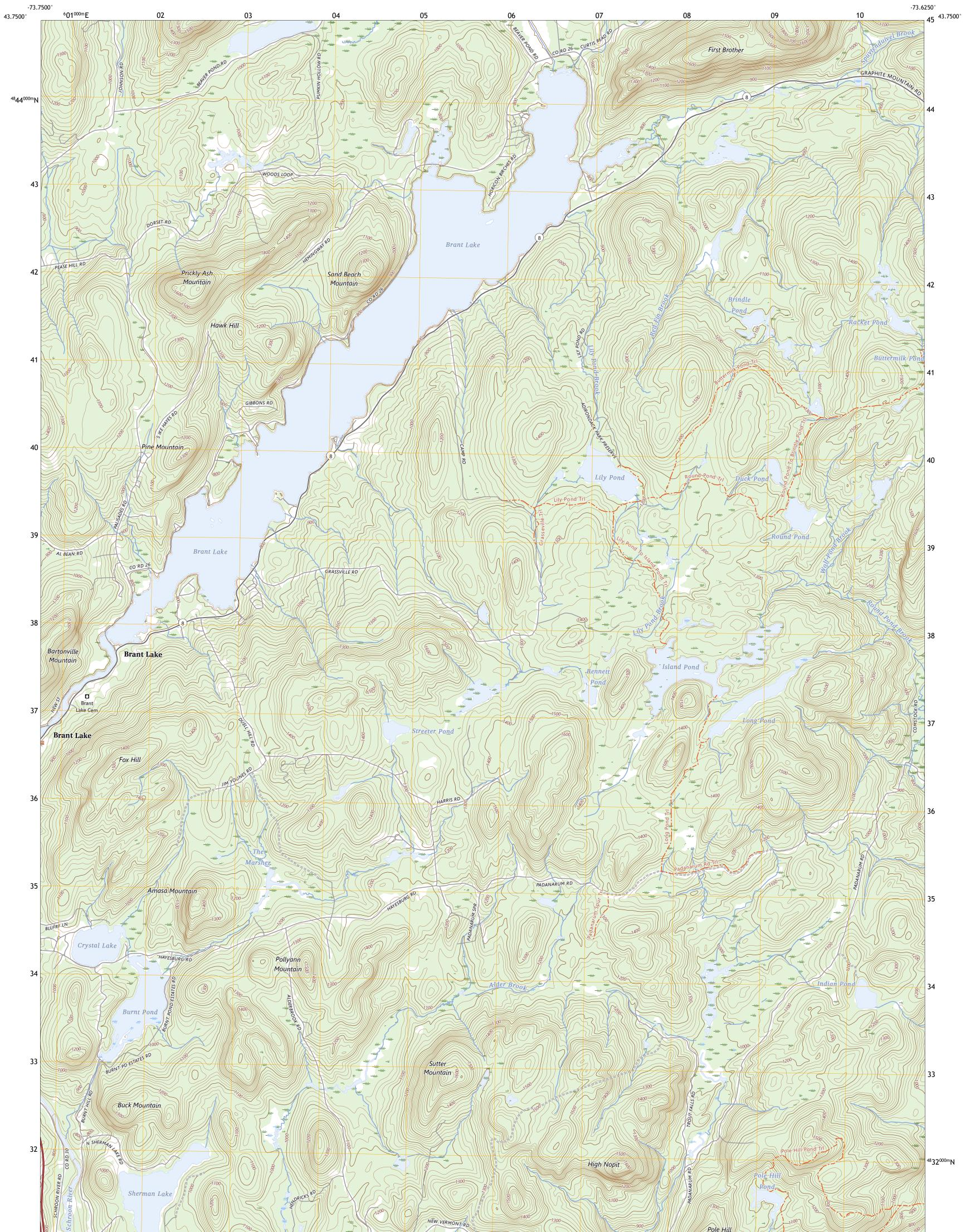
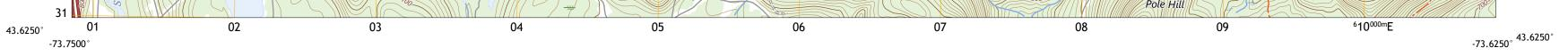


U.S. DEPARTMENT OF THE INTERIOR U.S. GEOLOGICAL SURVEY




BRANT LAKE QUADRANGLE NEW YORK - WARREN COUNTY 7.5-MINUTE SERIES





Produced by the United States Geological Survey North American Datum of 1983 (NAD83) World Geodetic System of 1984 (WGS84). Projection and 1 000-meter grid:Universal Transverse Mercator, Zone 18T This map is not a legal document. Boundaries may be generalized for this map scale. Private lands within government reservations may not be shown. Obtain permission before entering private lands.

.....NAIP, September 2017 - December 2017 U.S. Census Bureau, 2016GNIS, 1980 - 2023National Hydrography Dataset, 2003 - 2020National Elevation Dataset, 1998Multiple sources; see metadata file 2021 - 2022 Imagery.... Roads..... Names..... Hydrography..... Contours..... Boundaries.... Wetlands.... ..FWS National Wetlands Inventory 1986 - 2010





4WD

State Route