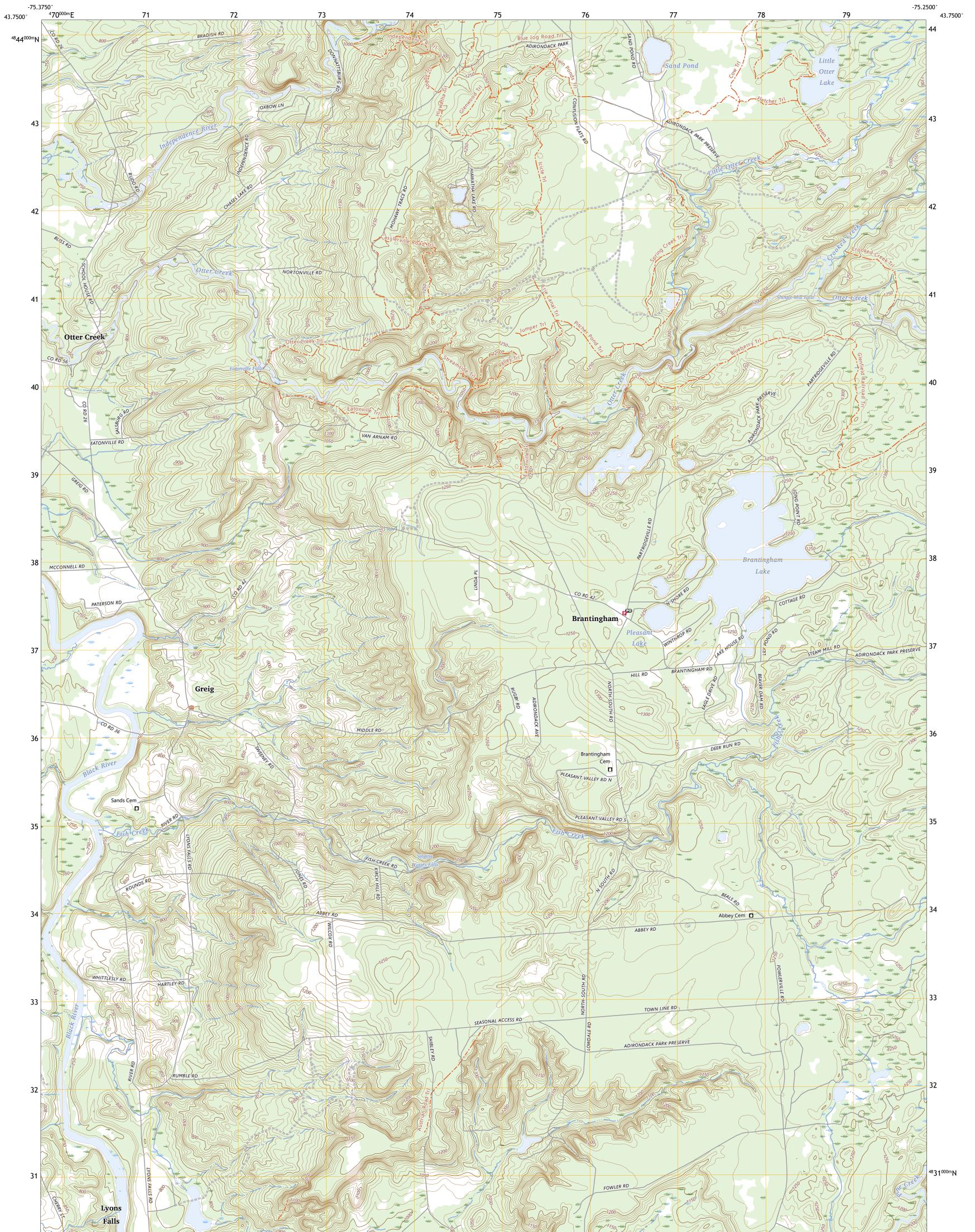


U.S. DEPARTMENT OF THE INTERIOR U.S. GEOLOGICAL SURVEY




BRANTINGHAM QUADRANGLE NEW YORK - LEWIS COUNTY 7.5-MINUTE SERIES





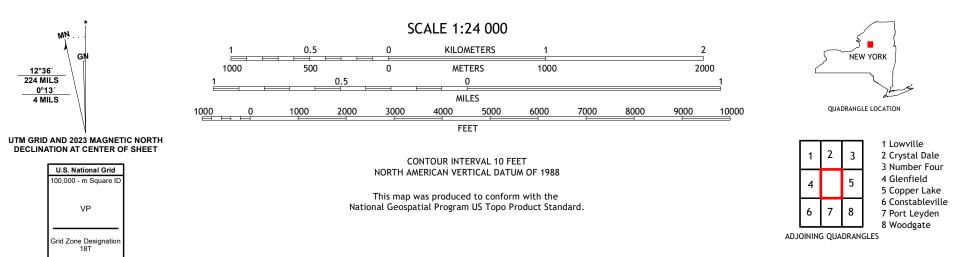
Produced by the United States Geological Survey North American Datum of 1983 (NAD83) World Geodetic System of 1984 (WGS84). Projection and 1 000-meter grid:Universal Transverse Mercator, Zone 18T This map is not a legal document. Boundaries may be generalized for this map scale. Private lands within government reservations may not be shown. Obtain permission before entering private lands.

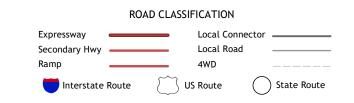


MN.

12°36´ 224 MILS

0°13′ 4 MILS





BRANTINGHAM, NY

2023

