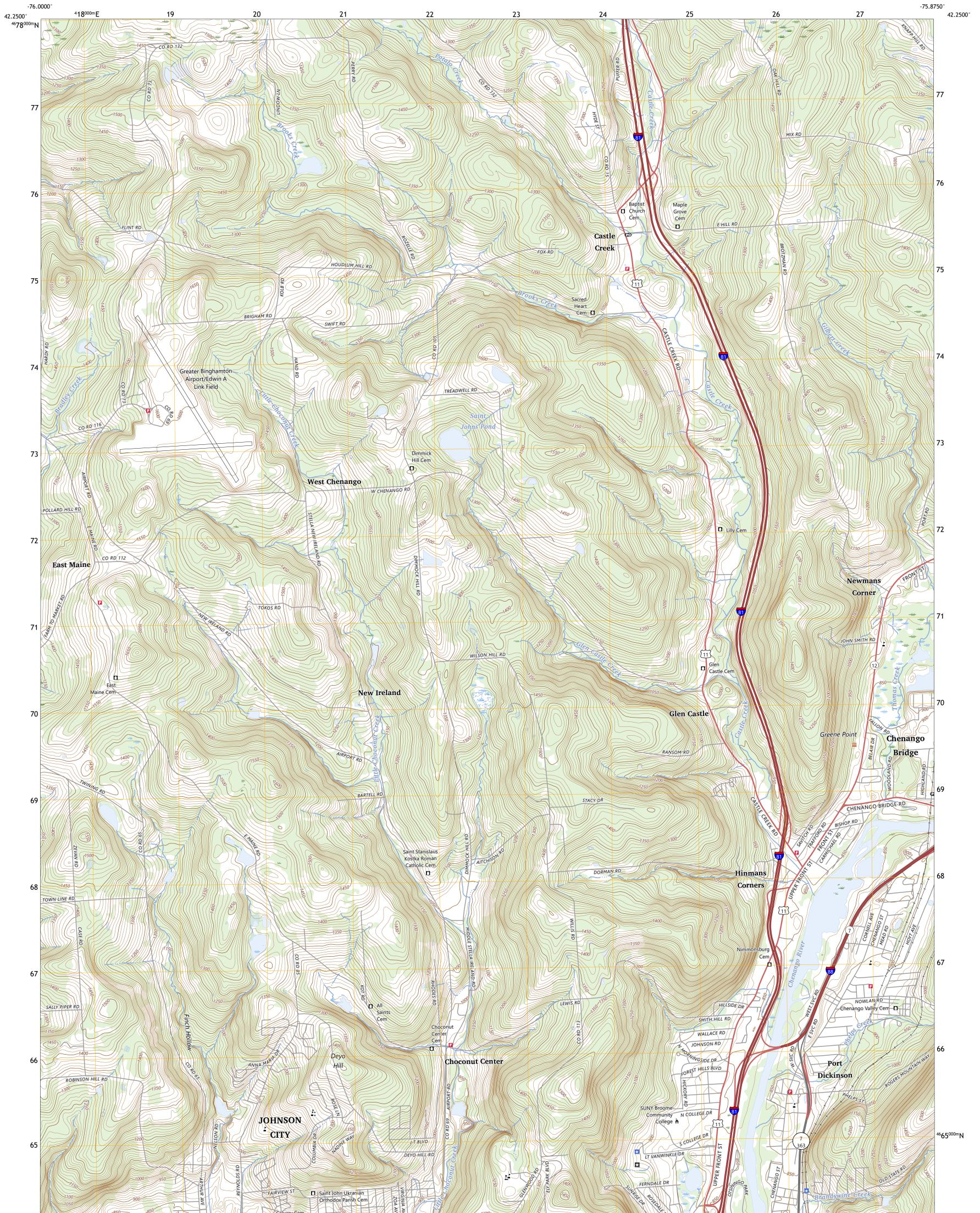
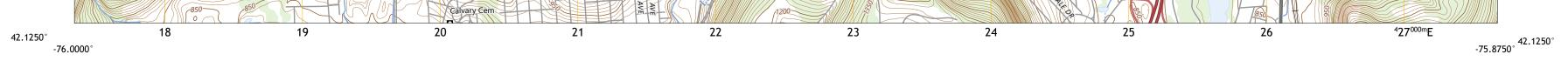


U.S. DEPARTMENT OF THE INTERIOR U.S. GEOLOGICAL SURVEY



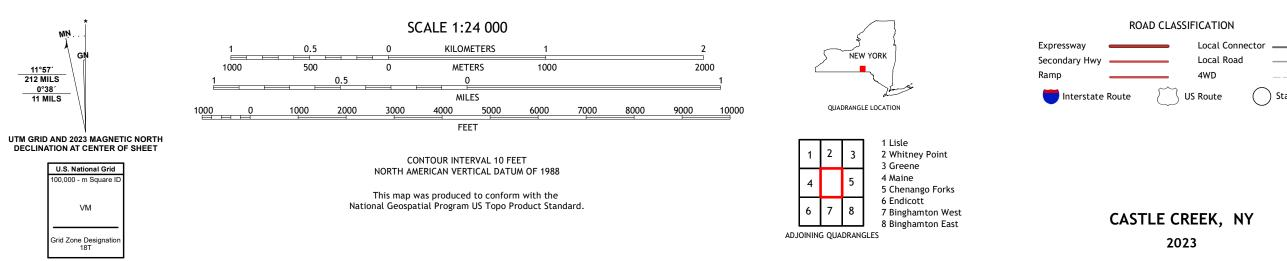
CASTLE CREEK QUADRANGLE NEW YORK - BROOME COUNTY 7.5-MINUTE SERIES





Produced by the United States Geological Survey North American Datum of 1983 (NAD83) World Geodetic System of 1984 (WGS84). Projection and 1 000-meter grid:Universal Transverse Mercator, Zone 18T This map is not a legal document. Boundaries may be generalized for this map scale. Private lands within government reservations may not be shown. Obtain permission before entering private lands.

Imagery......NAIP, September 2017 - December 2017Roads......U.S.CensusNames.......GNIS, 1980 - 2023Hydrography.....NationalHydrography Dataset, 2001 - 2021Contours.....NationalElevationBoundaries.....Multiplesources; seeMetlands.....FWSNationalWetlandsInventory1982 -1986





State Route