




CAYUGA QUADRANGLE NEW YORK 7.5-MINUTE SERIES





**Produced by the United States Geological Survey** North American Datum of 1983 (NAD83) World Geodetic System of 1984 (WGS84). Projection and 1 000-meter grid:Universal Transverse Mercator, Zone 18T This map is not a legal document. Boundaries may be generalized for this map scale. Private lands within government reservations may not be shown. Obtain permission before entering private lands.

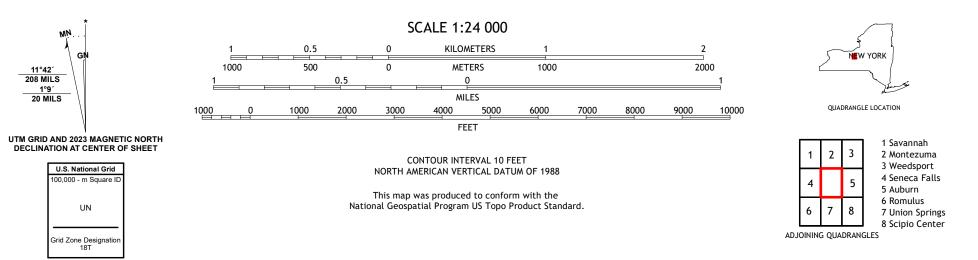


MŅ.

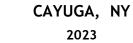
11°42′ 208 MILS

1°9´ 20 MILS

GI



ROAD CLASSIFICATION Local Connector Expressway Local Road Secondary Hwy 🗕 \_\_\_\_\_ \_\_\_\_ Ramp 4WD \_\_\_\_\_ US Route State Route lnterstate Route



NSN. 7643016386547