


Wetlands...

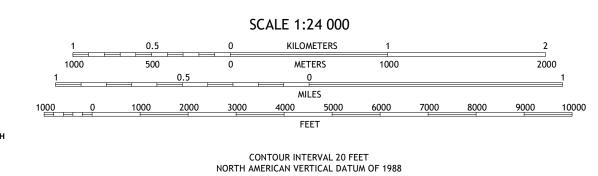
..FWS National Wetlands Inventory 1981 - 1985



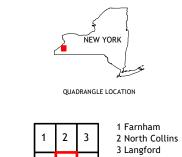
PH

PG

Grid Zone Designation



This map was produced to conform with the National Geospatial Program US Topo Product Standard.



ADJOINING QUADRANGLES

4 Perrysburg 5 Collins Center

6 Cherry Creek 7 New Albion

8 Cattaraugus

