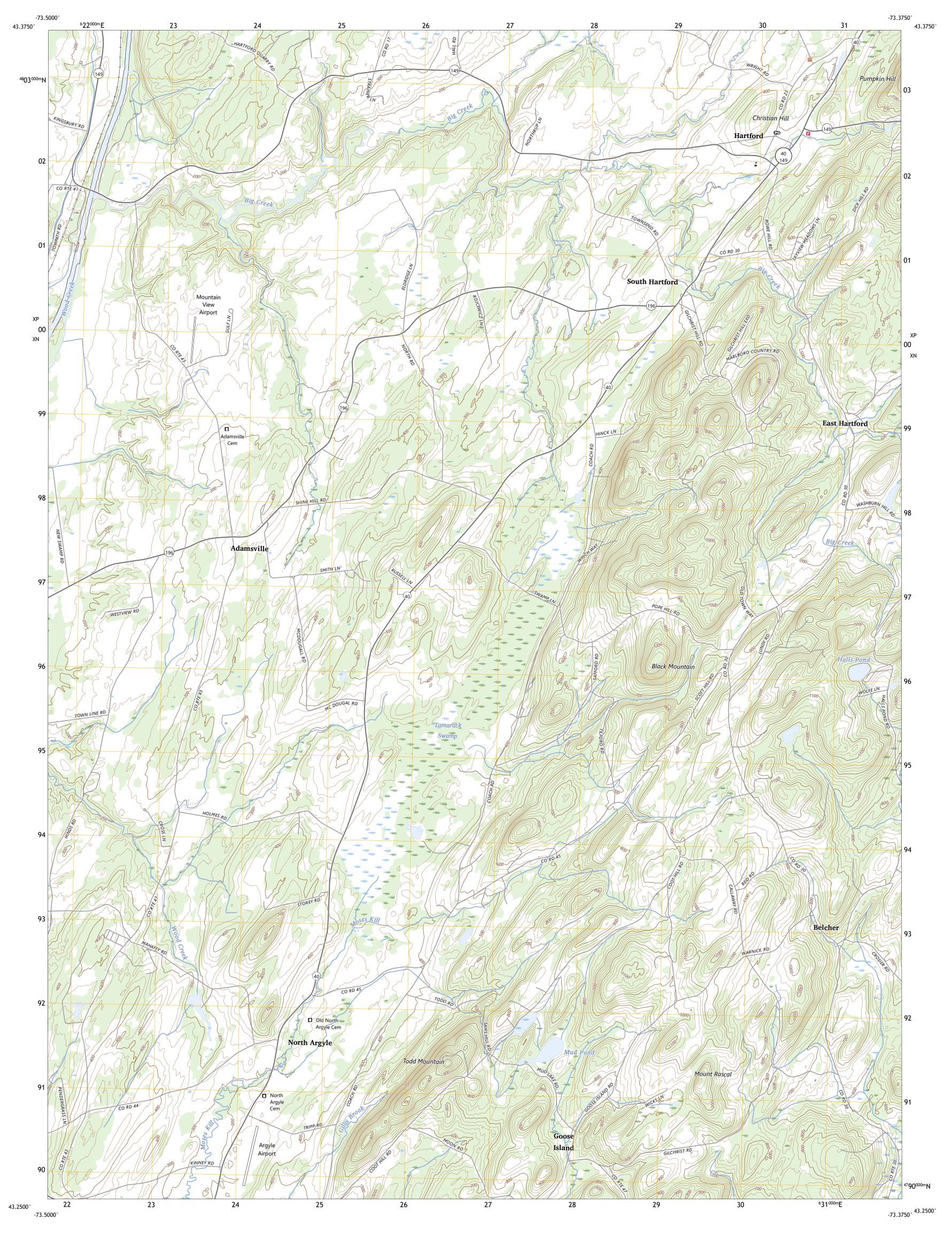
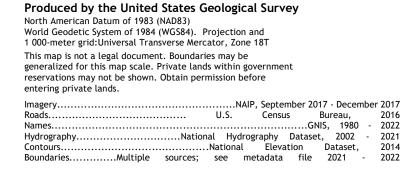
7.5-MINUTE SERIES








Wetlands....

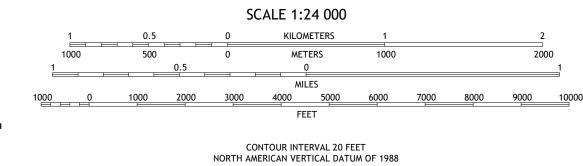
Wetlands Inventory 1986 - 2004



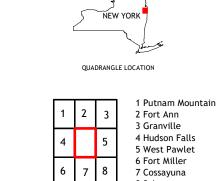
XP

XN

Grid Zone Designation



This map was produced to conform with the National Geospatial Program US Topo Product Standard.



ADJOINING QUADRANGLES

8 Salem

