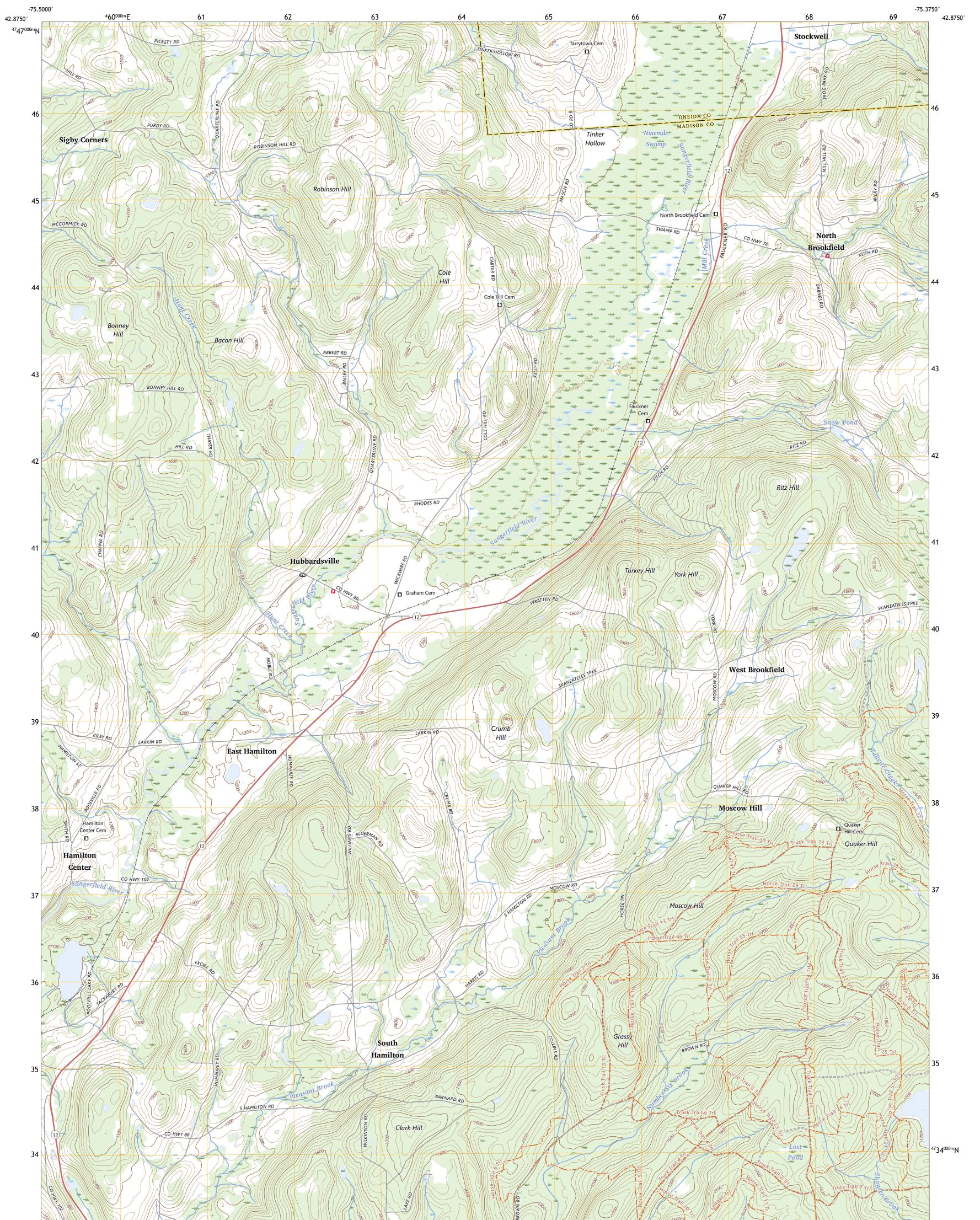
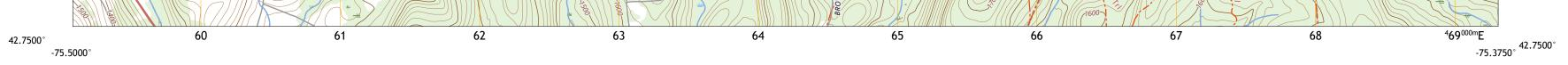


U.S. DEPARTMENT OF THE INTERIOR U.S. GEOLOGICAL SURVEY




HUBBARDSVILLE QUADRANGLE NEW YORK 7.5-MINUTE SERIES





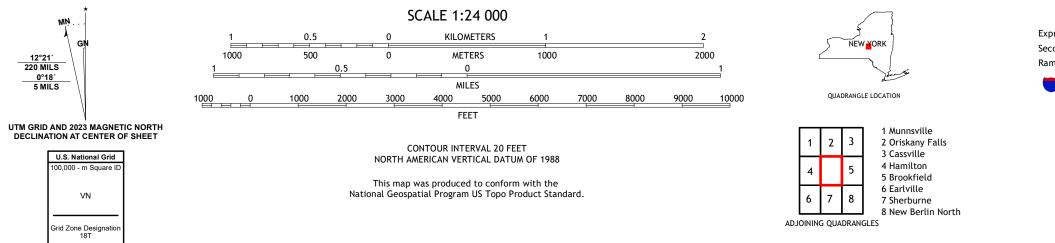
Produced by the United States Geological Survey North American Datum of 1983 (NAD83) World Geodetic System of 1984 (WGS84). Projection and 1 000-meter grid:Universal Transverse Mercator, Zone 18T This map is not a legal document. Boundaries may be generalized for this map scale. Private lands within government reservations may not be shown. Obtain permission before entering private lands.



MŅ

12°21′ 220 MILS

0°18′ 5 MILS



ROAD CLASSIFICATION Expressway Local Connector Local Road Secondary Hwy 🗕 _____ ____ Ramp 4WD _____ US Route State Route lnterstate Route

HUBBARDSVILLE, NY

2023

