


Imagery.... Roads..... Names.....

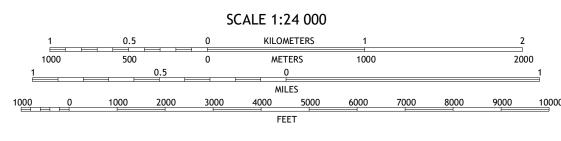
Wetlands...



WQ

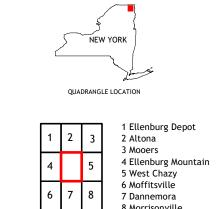
Grid Zone Designation

XQ



CONTOUR INTERVAL 20 FEET NORTH AMERICAN VERTICAL DATUM OF 1988

This map was produced to conform with the National Geospatial Program US Topo Product Standard.



ADJOINING QUADRANGLES

8 Morrisonville



