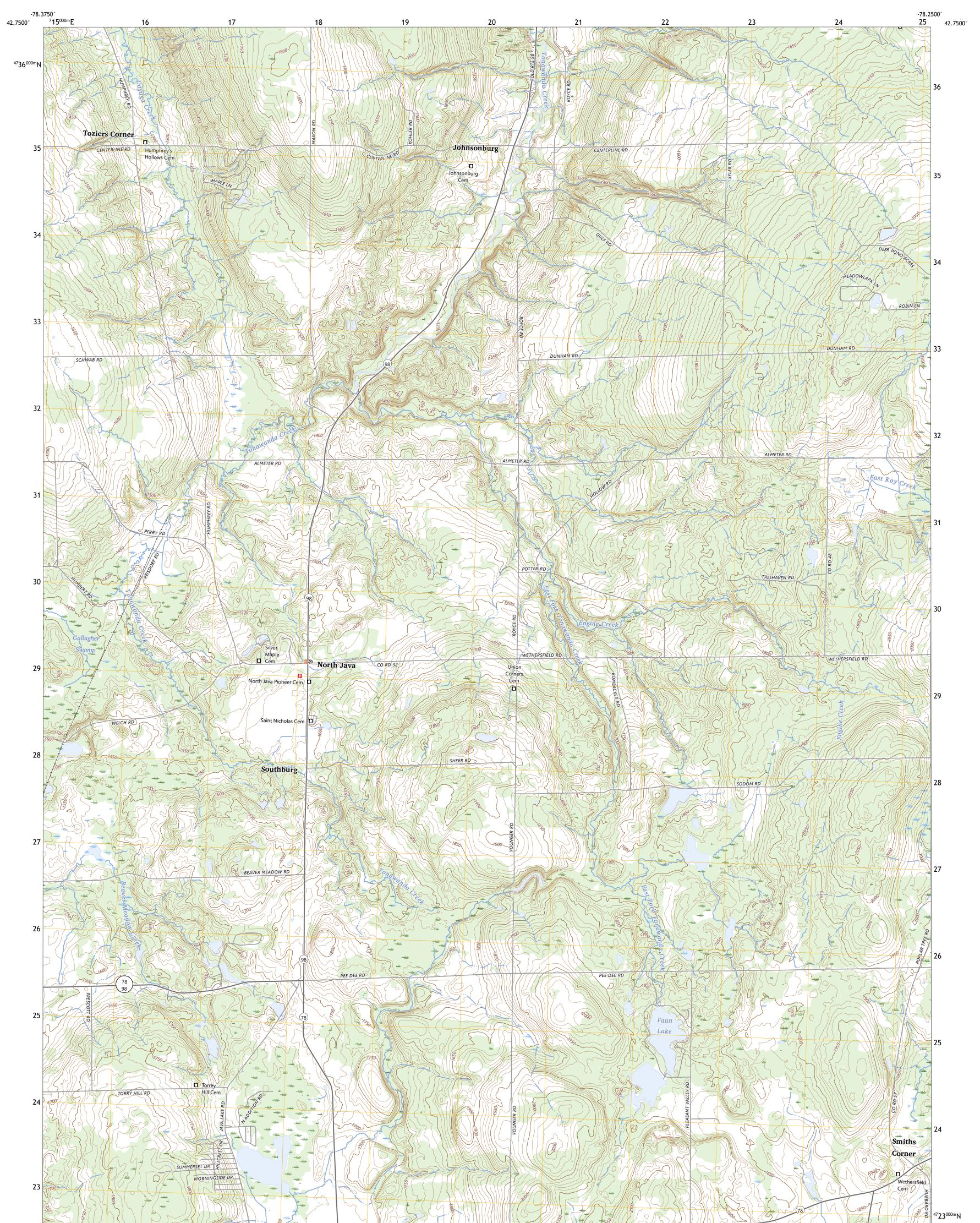



## U.S. DEPARTMENT OF THE INTERIOR U.S. GEOLOGICAL SURVEY



JOHNSONBURG QUADRANGLE NEW YORK - WYOMING COUNTY 7.5-MINUTE SERIES



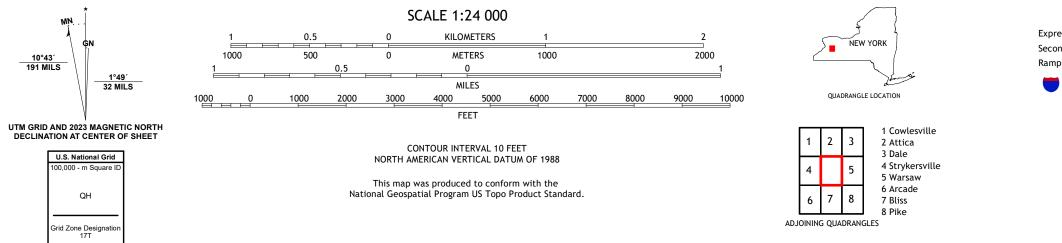


Produced by the United States Geological Survey North American Datum of 1983 (NAD83) World Geodetic System of 1984 (WGS84). Projection and 1 000-meter grid:Universal Transverse Mercator, Zone 17T This map is not a legal document. Boundaries may be generalized for this map scale. Private lands within government reservations may not be shown. Obtain permission before entering private lands.

.....NAIP, October 2017 - December 2017 U.S. Census Bureau, 2016 ......GNIS, 1980 - 2022 .....National Hydrography Dataset, 2003 - 2020 .....National Elevation Dataset, 2019 .....Multiple sources; see metadata file 2021 - 2022 Imagery.... Roads..... Names..... Hydrography..... Contours..... Boundaries.... Wetlands ..FWS National 1995 Wetlands... Inventory

MN

10°43′ 191 MILS





JOHNSONBURG, NY

2023

