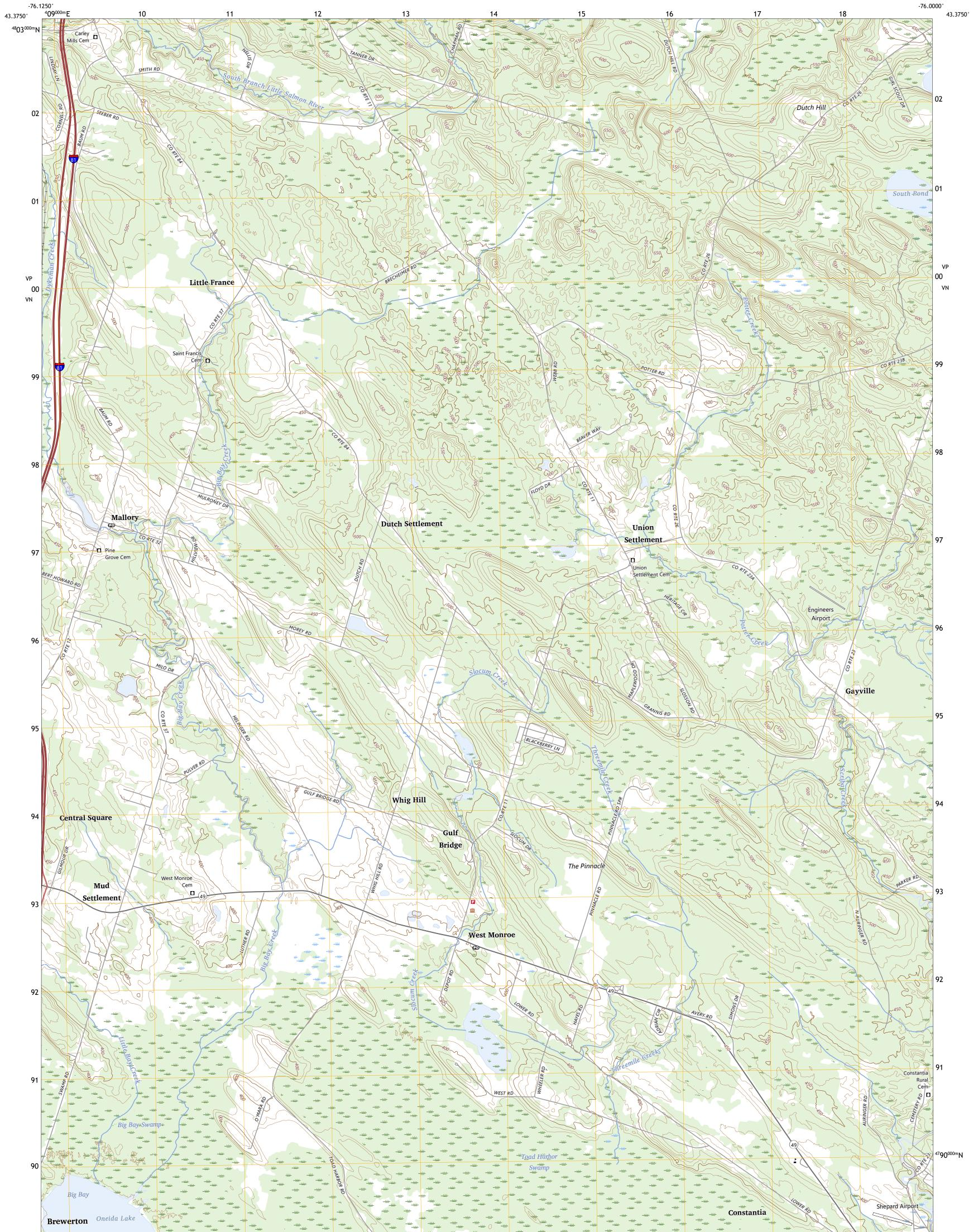


## U.S. DEPARTMENT OF THE INTERIOR U.S. GEOLOGICAL SURVEY




MALLORY QUADRANGLE NEW YORK - OSWEGO COUNTY 7.5-MINUTE SERIES





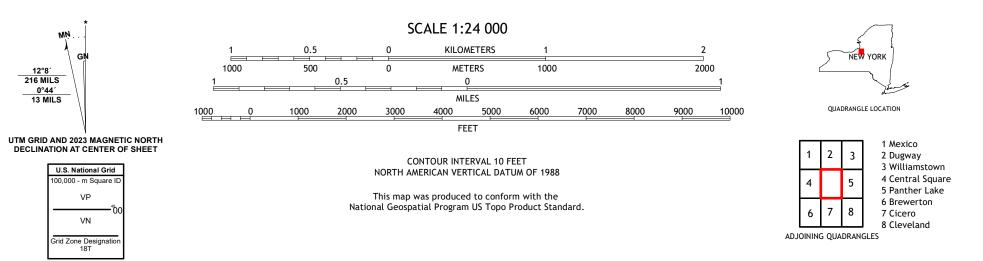
Produced by the United States Geological Survey North American Datum of 1983 (NAD83) World Geodetic System of 1984 (WGS84). Projection and 1 000-meter grid:Universal Transverse Mercator, Zone 18T This map is not a legal document. Boundaries may be generalized for this map scale. Private lands within government reservations may not be shown. Obtain permission before entering private lands.



MŅ

12°8′ 216 MILS

0°44′ 13 MILS



ROAD CLASSIFICATION Local Connector Expressway Local Road Secondary Hwy 🗕 \_\_\_\_\_ Ramp 4WD \_\_\_\_\_ US Route State Route Interstate Route



2023