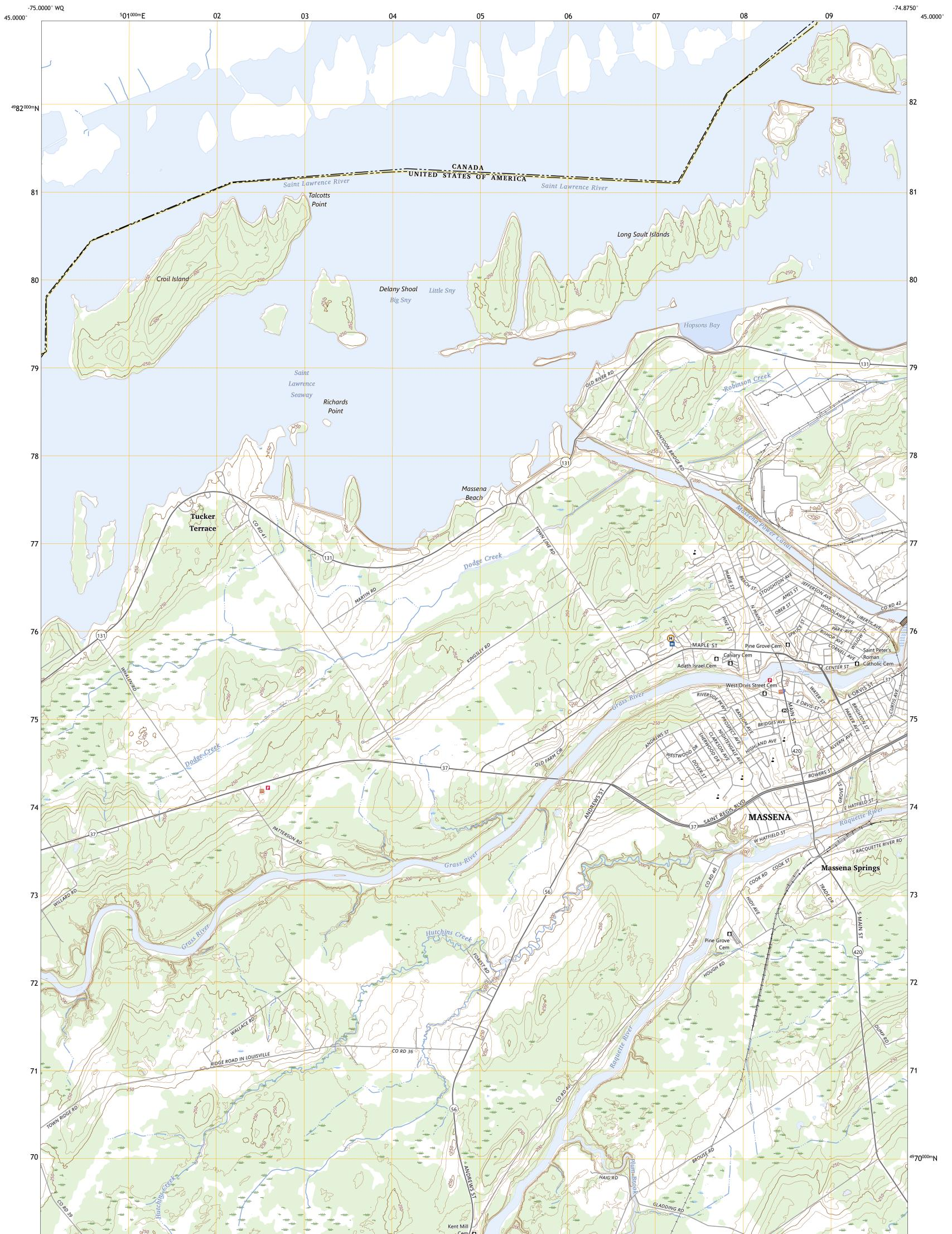
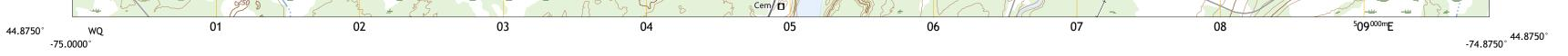




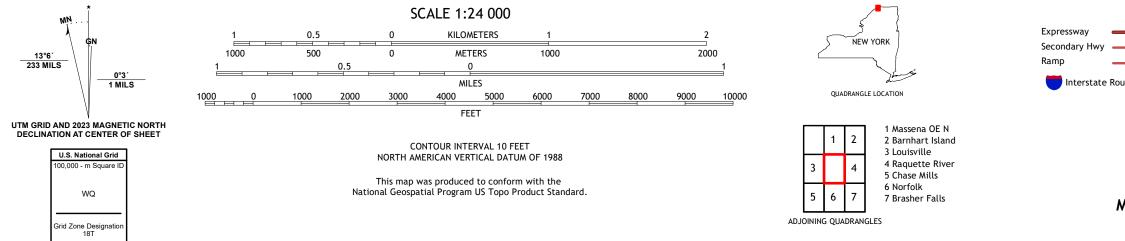
MASSENA QUADRANGLE NEW YORK - SAINT LAWRENCE COUNTY 7.5-MINUTE SERIES





Produced by the United States Geological Survey North American Datum of 1983 (NAD83) World Geodetic System of 1984 (WGS84). Projection and 1 000-meter grid:Universal Transverse Mercator, Zone 18T This map is not a legal document. Boundaries may be generalized for this map scale. Private lands within government reservations may not be shown. Obtain permission before entering private lands.

Imagery......NAIP, September 2017 - December 2017 Roads......U.S. Census Bureau, 2016 Names.....GNIS, 1980 - 2023 Hydrography.....National Hydrography Dataset, 2004 - 2019 Contours.....National Elevation Dataset, 2018 Boundaries.....Multiple sources; see metadata file 2018 - 2022 Wetlands.....FWS National Wetlands Inventory 1981



 ROAD CLASSIFICATION

 Expressway

 Secondary Hwy

 Local Connector

 Local Road

 4WD

 Interstate Route

 US Route
 State Route

MASSENA, NY, ON

2023

